## **Public Safety Commission Regular Meeting Agenda**

## Wednesday, November 5, 2014

## 6:00 P.M.

City Hall - Multipurpose Room 23825 Stuart Ranch Road

Call to Order

Roll Call

Pledge of Allegiance

Approval of Agenda

Report on Posting of Agenda – October 29, 2014

#### 1. Written and Oral Communications from the Public and Commissioners

- A. <u>Communications from the Public concerning matters which are not on the agenda but for which the Commission has subject matter jurisdiction</u>. The Commission may not act on these matters at this meeting. (30 minutes total time allotted)
- B. Commissioner reports, comments and inquiries. (15 minutes total time allotted)

#### 2. Consent Calendar

A. Previously Discussed Items

None.

- B. <u>New Items</u>
  - 1. <u>Approval of Minutes October 1, 2014</u>

Staff recommendation: Approve minutes of the Public Safety Commission Regular meeting of October 1, 2014.

Staff contact: Executive Assistant Linden, 310-456-2489 ext. 232

#### 3. Old Business

None.

#### 4. <u>New Business</u>

#### A. Draft 2014 Engineering and Traffic Survey

Staff recommendation: 1) Review the Speed Survey Recommendations from the Draft 2014 Engineering and Traffic Survey to Establish Speed Limits (Speed Survey); and 2) make a recommendation to the City Council that it adopt the Speed Survey and implement its speed limit recommendations.

Staff contact: Public Works Superintendent Aladjadjian, 310-456-2489 ext. 235

#### B. Update on Projects Affecting Traffic on Pacific Coast Highway (PCH) and City Streets

Staff recommendation: 1) Receive and file status updates on projects affecting traffic on PCH and City streets, including: a) PCH and Kanan Dume Road Intersection and Arrester Bed Improvements Project; b) PCH Bike Route Improvement Project; c) Fiscal Year 2014-2015 Street Maintenance; d) Bus Stop Enhancements; e) Caltrans maintenance work; and 2) provide questions to be asked during the City's biweekly conference call with Caltrans staff.

Staff contact: Public Works Superintendent Aladjadjian, 310-456-2489 ext. 235

#### C. Fireworks Policy Update

Staff recommendation: Receive and file update to Los Angeles County Fire Department policy regarding issuance of permits for fireworks shows in Malibu.

Staff contact: Executive Assistant Linden, 310-456-2489 ext. 232

#### D. Public Safety Agency Activity

Staff recommendation: Discuss recent Public Safety Agency activities and receive and file monthly activity reports from the County of Los Angeles Sheriff's Department, Fire Department and Lifeguard Division.

Staff contact: Executive Assistant Linden, 310-456-2489 ext. 232

#### Adjournment

#### **Future Meetings**

Wednesday, December 3, 2014 Wednesday, January 7, 2015 Wednesday, February 4, 2015 6:00 p.m. 6:00 p.m. 6:00 p.m. Regular Meeting Regular Meeting Regular Meeting

City Hall Multipurpose Room City Hall Multipurpose Room City Hall Multipurpose Room

#### **Guide to the City Commission Proceedings**

The Oral Communication portion of the agenda is for members of the public to present items which are not listed on the agenda, but are under the subject matter jurisdiction of the Commission. Although no action may be taken, the Commission and staff will follow up, at an appropriate time, on those items needing response. Each speaker is limited to (3) three minutes. Time may be surrendered by deferring (1) one minute to another speaker, not to exceed a total of (8) eight minutes. The speaker wishing to defer time must be present when the item is heard. In order to be recognized and present an item, each speaker must complete and submit to the Recording Secretary a Request to Speak form prior to the beginning of the item being announced by the Chair (forms are available at the entrance to the meeting room). Speakers are taken in the order slips are submitted.

Items in Consent Calendar Section A have already been considered by the Commission at a previous meeting where the public was invited to comment, after which a decision was made. These items are not subject to public discussion at this meeting because the vote taken at the previous meeting was final. Resolutions concerning decisions made at previous meetings are for the purpose of memorializing the decision to assure the accuracy of the findings, the prior vote, and any conditions imposed.

**Items in Consent Calendar Section B** have not been discussed previously by the Commission. If discussion is desired, an item may be removed from the Consent Calendar for individual consideration. Commissioners may indicate a negative or abstaining vote on any individual item by so declaring prior to the vote on the motion to adopt the entire Consent Calendar. Items excluded from the Consent Calendar will be taken up by the Commission following the action on the Consent Calendar. The Commission first will take up the items for which public speaker requests have been submitted. Public speakers shall follow the rules as set forth under Oral Communication.

**Old Business** items have appeared on previous agendas but have either been continued or tabled to this meeting with no final action having been taken. Public comment shall follow the rules as set forth under Oral Communication.

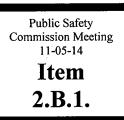
Items in New Business are items which are appearing for the first time for formal action. Public comment shall follow the rules as set forth under Oral Communication.

Copies of the staff reports or other written documentation relating to each item of business described above are on file in the office of the City Manager, Malibu City Hall, 23825 Stuart Ranch Road, Malibu, California and are available for public inspection during regular office hours which are 7:30 a.m. to 5:30 p.m., Monday through Thursday, and 7:30 a.m. to 4:30 p.m., Friday. Written materials distributed to the Commission within 72 hours of the Commission meeting are available for public inspection immediately upon distribution in the City Manager's office at 23825 Stuart Ranch Road, Malibu, California (Government Code Section 54957.5(b)(2). Copies of staff reports and written materials may be purchased for \$0.25 per page. Pursuant to State law, this agenda was posted at least 72 hours prior to the meeting.

The City Hall phone number is (310) 456-2489. To contact City Hall using a telecommunication device for the deaf (TDD), please call (800) 735-2929 and a California Relay Service operator will assist you. In compliance with the Americans with Disabilities Act, if you need special assistance to participate in this meeting, please contact Environmental Sustainability Director Victor Peterson, (310) 456-2489, ext. 251. Notification 48 hours prior to the meeting will enable the City to make reasonable arrangements to ensure accessibility to this meeting. [28 CFR 35.102-35.104 ADD Title II]. Requests for use of audio or video equipment during a Commission meeting should be directed to Alex Montano at (310) 456-2489, ext. 227, or amontano(@malibucity.org before 12:00 p.m. on the day of the meeting.

I hereby certify under penalty of perjury, under the laws of the State of California, that the foregoing agenda was posted in accordance with the applicable legal requirements. Dated this  $29^{th}$  day of October 2014.

inder cutive Assi<u>sta</u>nt 'Ex





# Public Safety Commission Agenda Report

То:	Chair Saul and Members	s of the Public Safety C	ommission
Prepared by:	Mary Linden, Executive	Assistant May A	July
Approved by:	Jim Thorsen, City Mana		
Date prepared:	October 9, 2014	Meeting date:	November 5, 2014
Subject:	<u> Approval of Minutes – O</u>	<u>ctober 1, 2014</u>	

<u>RECOMMENDED ACTION</u>: Approve minutes of the Public Safety Commission Regular meeting of October 1, 2014.

<u>DISCUSSION:</u> Staff has prepared draft minutes for the Public Safety Commission Regular meeting of October 1, 2014 and hereby submits the minutes to the Commission for approval.

#### ATTACHMENTS:

Draft Minutes of the October 1, 2014 Public Safety Commission Regular meeting

#### MINUTES MALIBU PUBLIC SAFETY COMMISSION REGULAR MEETING OCTOBER 1, 2014 MULTIPURPOSE ROOM 6:00 P.M.

#### CALL TO ORDER

Chair Saul called the meeting to order at 6:05 p.m.

#### ROLL CALL

The following persons were recorded in attendance by the Recording Secretary:

PRESENT: Chair David Saul; Vice Chair Chris Frost; and Commissioners Marlene Matlow and Carol Randall

ABSENT: Commissioner Meril May

ALSO PRESENT: Bob Brager, Public Works Director; Arthur Aladjadjian, Public Works Superintendent; Lieutenant Jim Royal, Los Angeles County Sheriff's Department Liaison; and Mary Linden, Recording Secretary

#### PLEDGE OF ALLEGIANCE

Fire Department Battalion Chief Anthony Williams led the Pledge of Allegiance.

#### APPROVAL OF AGENDA

MOTION Commissioner Randall moved and Chair Saul seconded a motion to approve the agenda. The motion carried 4-0, Commissioner May absent.

#### **REPORT ON POSTING OF AGENDA**

Recording Secretary Linden reported that the agenda for the meeting was properly posted on September 24, 2014.

#### ITEM 1.A. PUBLIC COMMENTS

Graeme Clifford stated he had just learned that Caltrans would conduct paddle repairs along Pacific Coast Highway (PCH) next week. He expressed frustration with how traffic routinely backed up on PCH approaching Topanga. He discussed proposed medical marijuana facilities on PCH and potential safety hazards. He asked for an update on improvements at the intersection of PCH and Las Flores. He stated the closure of Rindge Dam was a safety improvement. Al Broussard deferred his time to Shea Broussard.

Shea Broussard, a former Malibu resident, stated he lost his home in the 1993 fire. He distributed information about Flamemapper, a web-based software program for wildfire protection strategies and planning. He discussed how the program helped communities to plan for and mitigate fire emergencies.

Chair Saul suggested that Mr. Broussard contact Emergency Services Coordinator Davis.

Commissioner Matlow requested discussion of Flamemapper be added to a future agenda.

#### ITEM 1.B. COMMISSIONER COMMENTS

Commissioner Matlow stated she pulled information together she hoped to submit to the local papers about emergency preparedness. She stated she was going to meet with Emergency Services Coordinator Davis regarding the next steps. She requested a Southern California Edison representative attend a future meeting to discuss lighting on the highway.

Commissioner Randall agreed with Mr. Clifford regarding the need for an adjustment to the timing of the signal at PCH and Topanga Canyon. She agreed with Mr. Clifford regarding improvements needed along PCH at Las Flores and Rambla Pacifico. She stated drivers exiting the gas station near there were confused by the signals.

Vice Chair Frost discussed his participation in the Las Virgenes-Malibu Council of Government's bike count at Trancas on September 27 and 30. He stated approximately 50 percent of cyclists ran the red light on PCH at Trancas on Saturday. He discussed ongoing safety problems with pedestrians crossing the highway near Corral Canyon. He suggested the City work on finding a permanent solution. He commended the City's work on PCH at Trancas and Morning View. He asked for an update on the valet ordinance.

#### ITEM 2 CONSENT CALENDAR

## MOTION Commissioner Matlow moved and Vice Chair Frost seconded a motion to approve the Consent Calendar.

Commissioner Randall requested the motion for Item No. 4.B. on page 6 of the minutes from the September 3, 2014 Regular meeting be corrected to state that the signage requested was to prohibit exiting onto PCH and directing traffic to utilize the Trancas Canyon exit from the shopping center.

The question was called and the motion carried 4-0, as amended, Commissioner May absent.

Malibu Public Safety Commission Regular Meeting Minutes of October 1, 2014 Page 3 of 7

The Consent Calendar consisted of the following items:

- A. <u>Previously Discussed Items</u> None.
- B. <u>New Items</u>
  - 1. <u>Approval of Minutes September 3, 2014</u> Staff recommendation: Approve minutes of the Public Safety Commission Regular meeting of September 3, 2014.

ITEM 3 OLD BUSINESS

None.

#### ITEM 4 NEW BUSINESS

Item Nos. 4.A. and 4.B. were heard concurrently.

- <u>Public Safety Agencies Annual Service Review</u>
   Staff recommendation: Develop Discuss recent Public Safety Agency activities and receive and file monthly activity reports from the County of Los Angeles Sheriff's Department, Fire Department and Lifeguard Division.
- B. <u>Public Safety Agency Activity</u>

Staff recommendation: Discuss recent Public Safety Agency activities and receive and file monthly activity reports from the County of Los Angeles Sheriff's Department, Fire Department and Lifeguard Division.

Recording Secretary Linden introduced Los Angeles County Sheriff's Department Captain Patrick Davoren, Los Angeles County Fire Department Battalion Chief Anthony Williams and Community Services Liaison Maria Grycan, and Los Angeles County Fire Department Lifeguard Section Chief Fernando Boiteux.

Community Services Liaison Grycan presented the Fire Department's report. She recommended Pulse Point, a cellphone app that could notify the phone owner of someone nearby who was in need of CPR, so lifesaving efforts could be in process before paramedics arrived. Battalion Chief Williams discussed augmented staffing in Malibu for the Red Flag Warning in effect at least through tomorrow.

In response to Commissioner Matlow, Community Services Liaison Grycan stated the Fire Department could come to a home or community gathering to teach groups CPR. Commissioner Matlow discussed NextDoorPointDume.com. She discussed the concerns many people had for the health and safety of pets and children due to numerous fireworks displays off the Malibu coast. In response to Malibu Public Safety Commission Regular Meeting Minutes of October 1, 2014 Page 4 of 7

Commissioner Matlow, Community Services Liaison Grycan stated the Fire Department was going to discuss policy and procedures regarding fireworks permits with the City Manager. She stated the community's concerns would be taken into consideration in amending the policy.

In response to Commissioner Matlow, Community Services Liaison Grycan stated the Fire Department could not set a limit for the number of fireworks displays permitted.

Chair Saul stated the major problem with the most recent fireworks show was that it was allowed to start earlier than the original time on the permit, which had been communicated to the community. In response to Commissioner Matlow, Community Services Liaison Grycan confirmed a Fire Department representative was required to be in attendance at the location to which a fireworks permit was issued.

Commissioner Matlow asked how Fire Department personnel got to people in need in Paradise Cove during congested summer months.

Chair Saul thanked all the public safety agencies for the services they provide to the City. He commended firefighters for their professionalism. Community Services Liaison Grycan stated the firefighters wanted to work in Malibu.

Lifeguard Section Chief Boiteux stated 2014 was a very busy year. He stated there had been over 4,000 rescues already in 2014 and beach attendance was on track for a 30-year record. In response to Chair Saul, Chief Boiteux stated staffing was steady, the budget was strong, and staffing was not expected to be reduced.

Commissioner Randall discussed an inexperienced surfer who lost his life in the recent high surf conditions. In response to Commissioner Randall, Chief Boiteux explained how the tide changed the ocean floor and resulting tide changes.

Lt. Royal stated the Beach Team and Lifeguards worked very well together this summer. Battalion Chief Williams and Lt. Royal discussed how the Fire Department and Sheriff's Department were preparing for the high fire danger this weekend and throughout the fire season.

Vice Chair Frost left the meeting at 6:58 p.m.

Lt. Royal stated the Lost Hills Station was on NextDoor.com at Captain Davoren's request. Captain Davoren stated it was the future of community policing.

Malibu Public Safety Commission Regular Meeting Minutes of October 1, 2014 Page 5 of 7

> C. <u>2014 Summer Beach Enforcement Operation Summary</u> Staff recommendation: Receive and file summary report of the 2014 Summer Beach Enforcement Operation.

Lt. Royal presented the report. He stated the 2014 Beach Team was a success. He discussed increased parking control and enforcement on the busy weekends. He commended the Beach Team for its dedication and introduced Tuyet Alcala, a parking control officer. He discussed a 10-year statistical review of collisions he conducted. He stated the numbers had not drastically increased, but may seem so because the information was more available to the public. He stated heightened awareness of PCH traffic safety and stronger enforcement by the Sheriff's Department could be factors in keeping collision numbers from increasing.

Vice Chair Frost returned to the dais at 7:06 p.m.

Commissioner Matlow complimented Lt. Royal for doing an excellent job for the community and for the Commission. She requested Captain Davoren authorize a traffic sergeant or traffic expert to attend future Commission meetings to address specific traffic enforcement issues. Commissioner Randall agreed with Commissioner Matlow and added that the Commission was still interested in having the Sheriff's Department work with the City to get safety educational information to the local media.

At the request of Commissioner Randall, Chair Saul re-opened Item No. 4.B.

#### B. Public Safety Agency Activity (continued)

Commissioner Randall questioned why there were no bicycle-related citations in the Sheriff's report, despite numerous infractions being observed, including riding through stop signs and red lights.

Captain Davoren stated the Sheriff's Department was meeting regularly with representatives of the Los Angeles County Bicycle Coalition.

Lt. Royal discussed different interpretations of the vehicle code for when bicyclists could take a lane. Commissioner Randall stated PCH was often relegated to a two-lane highway on busy weekends when groups of cyclists took a lane for the length of the highway. Captain Davoren stated deputies would be instructed to step up enforcement, especially for bikes running through stop signs and red lights. Malibu Public Safety Commission Regular Meeting Minutes of October 1, 2014 Page 6 of 7

#### D. <u>Update on Projects Affecting Traffic on Pacific Coast Highway (PCH) and City</u> Streets

Staff recommendation: 1) Receive and file status updates on projects affecting traffic on PCH and City streets, including: a) PCH and Kanan Dume Road Intersection and Arrester Bed Improvements Project; b) PCH Bike Route Improvement Project; c) Fiscal Year 2014-2015 Street Maintenance; d) PCH Seawall Project near Las Tunas State Beach; e) Bus Stop Enhancements; f) Caltrans maintenance work; and 2) provide questions to be asked during the City's biweekly conference call with Caltrans staff.

Don Schmitz discussed his work with Caltrans on intersection improvements at PCH at Webb Way and PCH at Cross Creek Road as part of his La Paz project. He explained that a right turn lane would be added, the left turn pocket deepened and a bike lane added. He stated all improvements would be in the public right of way and no parking would be removed.

In response to Chair Saul, Public Works Director Brager stated the draft speed survey had been reviewed by the traffic engineer and would be presented to the Commission for review at its November 5, 2014 meeting. In response to Chair Saul, Public Works Director Brager stated staff was actively researching other cities' valet ordinances. In response to Vice Chair Frost, Public Works Superintendent Aladjadjian confirmed the ordinance would apply to all valets operating on PCH. Vice Chair Frost suggested staff look at OSHA requirements for road workers.

In response to Chair Saul, Sheik Moinuddin, Caltrans Senior Traffic Engineer, stated the revised plan for the right turn lane at the Trancas shopping center had not yet been received from the developer. Omid Ghaemi, Acting Chief for the Caltrans Office of Permits, stated the application had been inactive for approximately six months. Chair Saul asked why Caltrans could not just do the work. He asked if Caltrans had suggestions for making the safety improvements at Trancas happen sooner. Mr. Ghaemi agreed with Chair Saul's assessment of the situation, but stated there was a right of way dedication involved that limited Caltrans' options. He stated it should be a collaborative effort. He stated Caltrans would pursue the property owner more aggressively and more assertively to make it happen. He stated Caltrans was not in a good position due to right of way limitations. Vice Chair Frost stated someone from Caltrans needs to phone the developer.

Graeme Clifford requested an update on any remedial work planned for the intersection at PCH and Las Flores Canyon. Mr. Moinuddin stated Caltrans would have to work with the City to develop a design to correct the problems. He stated the close proximity of the two signals at Las Flores and Rambla Pacifico presented problems for resolving the safety issues.

Malibu Public Safety Commission Regular Meeting Minutes of October 1, 2014 Page 7 of 7

Public Works Director Brager agreed that the Las Flores intersection was the most dangerous intersection in the City. He discussed the City's process for making safety improvements in that area. He stated Measure R funds were designated for improvements at that location.

Commissioner Randall asked if there was anything planned to alleviate the traffic bottleneck at PCH and Cross Creek Road. Mr. Ghaemi discussed mitigation measures included in the La Paz project. Don Schmitz discussed specific changes to be implemented, including widening the lanes to full, standard width, that were included in the environmental impact report. He discussed the need to remove a sycamore tree. He requested the commissioners express their support for the project to the Planning Commission.

#### ADJOURNMENT

MOTION

At 8:26 p.m., Vice Chair Frost moved and Commissioner Matlow seconded a motion to adjourn. The motion carried 4-0, Commissioner May absent.

Approved and adopted by the Public Safety Commission of the City of Malibu on \_\_\_\_\_\_.

DAVID SAUL, Chair

ATTEST:

MARY LINDEN, Recording Secretary





# Public Safety Commission Agenda Report

То:	Chair Saul and Members of t	he Public Safety Commission
Prepared by:	Arthur Aladjadjian, Public Wo	orks Superintendent
Approved by:	Jim Thorsen, City Manage	ee)
Date prepared:	October 14, 2014	Meeting date: November 5, 2014
Subject:	Draft 2014 Engineering and T	Traffic Survey

<u>RECOMMENDED ACTION</u>: 1) Review the Speed Survey Recommendations from the Draft 2014 Engineering and Traffic Survey to Establish Speed Limits (Speed Survey); and 2) make a recommendation to the City Council that it adopt the Speed Survey and implement its speed limit recommendations.

<u>DISCUSSION</u>: The Speed Survey is intended to serve as the basis for the establishment and enforcement of speed limits for street segments within the City of Malibu.

Speed surveys are required by Section 40802(a) of the California Vehicle Code (CVC) and the national Uniform Vehicle Code in order to enforce speed limits by radar. State law requires speed zones to be evaluated on a regular basis to ensure that the posted speed limits are justified for the road conditions. Under CVC Sections 627 and 40802, engineering and traffic surveys that are older than 7 years can result in challenges of evidence of speeding that is obtained by radar.

Since the most recent Engineering and Traffic Survey for the City was conducted in 2007, a new survey has been prepared in order to continue radar enforcement of speed limit violations through the utilization of current data.

The Speed Survey includes the review and analysis of 40 road segments within the City limits and was conducted in accordance with the CVC. The survey includes field observations and an inventory of road geometrics, review of accident data, evaluation of surrounding land use, roadway crossings and other relevant information, such as roadway and roadside conditions that may contribute to special circumstances. The location and

presence of existing speed limit signs were also reviewed and documented. Additionally, traffic counts were conducted for each road segment.

Within the Speed Survey, Table 3: Speed Survey Recommendations (attached) summarizes observations and data for the 40 City road segments and includes the recommendation of 3 changes to speed limits within the City:

SEGMENT NO.	SEGMENT LOCATION	EXISTING (POSTED) SPEED LIMIT	PROPOSED SPEED LIMIT
	Big Rock Drive between		
	Cool Oak Way and	30 miles per	
1	Pacific Coast Highway	hour (MPH)	25 MPH
	Busch Drive between		
	Merritt Drive and Pacific		
7	Coast Highway	30 MPH	25 MPH
	Carbon Canyon Road		
	between Carbon Mesa		
	and Pacific Coast		
8	Highway	30 MPH	25 MPH

For Segment Nos. 1, 7, and 8, the speed limit is recommended to be decreased by 5 miles per hour (MPH) from the posted speed limit based on the 85<sup>th</sup> percentile speed and the accident history for each segment. All others segments in the study are proposed to remain unchanged from the current posted speed limits as noted in the report.

It is important to note that the Speed Survey does not include Pacific Coast Highway as it is owned, maintained and regulated by the State of California. The Speed Survey also does not include any private roads within the City limits.

Staff intends to recommend to the City Council that the speed limit recommendations in the report be adopted. Staff suggests the Commission make a recommendation to the City Council that it adopt the Speed Survey and implement the speed limit recommendations. The Commission's recommendations will be included in staff's City Council agenda report.

ATTACHMENTS: Table 3: Speed Survey Recommendations

Page 2 of 2

## **Kimley**»Horn

Location Number	Location Name	Limit (From)	Limit (To)	Existing Speed Limit	85th Percentile Speed	Recommended Speed Limit (mph)	Justification
1	Big Rock Dr	Cool Oak Way	РСН	(mph) 30	(mph) 32	25	Restricted sight distance from horizontal and vertical road curvature
2	Birdview Av	Westward Beach	Cliffside Dr	25	31	25	Restricted sight distance from vertical and horizontal road curvature
3	Boniface Dr	Portshead Rd	Fernhill Dr	25	31	25	Restricted sight distance from horizontal and vertical road curvature
4	Portshead Rd	РСН	Boniface Dr	25	32	25	Restricted sight distance from vertical and horizontal road curvature
5.	Broad Beach Rd	РСН	PCH	30	34	30	Residential density
6	Busch Dr	Calpine Dr	Merritt Dr	30	36	30	Restricted sight distance from horizontal road
7	Busch Dr	Merritt Dr	РСН	30	32	25	High collision rate and restricted sight distance from vertical and horizontal road curvature
8	Carbon Canyon Rd	Carbon Mesa	РСН	30	32	25	Restricted sight distance from vertical and horizontal road curvature
9	Carbon Mesa	End	Carbon Canyon Rd	25	31	25	Restricted sight distance from vertical road curvature
10	Civic Center Way	Malibu Canyon Rd	Webb Way	40	46	40	Restricted sight distance from horizontal road curvature, residential density and no sidewalks
11	Civic Center Way	Webb Way	Cross Creek Rd	25	31	25	High pedestrian activity
12	Cliffside Dr	Birdview Av	Fernhill Dr	30	33	30	Residential density and no sidewalks
13	Corral Canyon Rd	City Limit	РСН	30	36	30	Restricted sight distance from vertical and horizontal road curvature
14	Cross Creek Rd	Civic Center Way	РСН	25	22	25	85th percentile speed
15	Dume Dr	Heathercliff Rd	Cliffside Dr	30	36	30	Residential density
16	Encinal Canyon Rd	North City Limit	РСН	45	49	45	Restricted sight distance from vertical and horizontal road curvature
17	Fernhill Dr	Grayfox Street	Cliffside Dr	25	31	25	Residential density and high collision rate
18	Fernhill Dr	Wildlife Rd	Grayfox Street	25	28	25	Restricted sight distance from vertical road curvature

#### **Table 3: Speed Survey Recommendations**

City of Malibu Engineering and Traffic Survey for Speed Limits –Draft Report

## **Kimley**»Horn

Location Number	Location Name	Limit (From)	Limit (To)	Existing Speed Limit (mph)	85th Percentile Speed (mph)	Recommended Speed Limit (mph)	Iustification
19	Guemsey Av	Morning View Dr	PCH	30	33	30	Restricted sight distance from vertical and horizontal road curvature
20	Heathercliff Rd	РСН	Wandermere Rd	25	29	25	Restricted sight distance from vertical road curvature and residential density
21	John Tyler Dr	Pepperdine University Entrance	РСН	NP	25	25	85th percentile speed
22	Kanan Dume Rd	North City Limit	РСН	50	49	50	85th percentile speed
23	Las Flores Canyon Rd	North City Limit	РСН	25	. 32	25	High collision rate and restricted sight distance from vertical and horizontal road curvature
24	Latigo Canyon Rd	North City Limit	РСН	30	37	30	Restricted sight distance from vertical and horizontal road curvature
25	Malibu Canyon Rd	North City Limit	Civic Center Way	45	50	45	Restricted sight distance from vertical and horizontal road curvature
26	Malibu Canyon Rd	Civic Center Way	РСН	45	48	45	Restricted sight distance from vertical and horizontal road curvature
27	Malibu Country Dr	John Tyler Dr	John Tyler Dr	NP	39	25	Fronting Residential; Prima Facie Speed Limit
28	Malibu Rd	РСН	West of Webb Way	25	30	25	Residential density and high collision rate
29	Malibu Rd	East of Webb Way	РСН	25 -	31	25	Residential density and high collision rate
30	Merritt Dr	Morning View Dr	Busch Dr	30	35	30	Restricted sight distance from vertical and horizontal road curvature
31	Morning View Dr	Guemsey Av	Via Cabrillo	30	35	30	Restricted sight distance from vertical and horizontal road curvature
32	Morning View Dr	Via Cabrillo	РСН	30	29	30	85th percentile speed
33	Phillip Av	Morning View Dr	Cuthbert Rd	NP	37	30	Restricted sight distance from vertical and horizontal road curvature
34	Rambla Vista	РСН	PCH	25	21	25	85th percentile speed
35	Trancas Canyon Rd	North City Limit	РСН	30	37	30	Restricted sight distance from vertical and horizontal road curvature
36	Westward Beach Rd	РСН	Birdview	30	28	30	85th percentile speed

## **Kimley**»Horn

Location Number	Location Name	Limit (From)	Limit (To).	Existing Speed Limit (mph)	85th Percentile Speed (mph)	Recommended Speed Limit (mph)	Justification
37	Wildlife Rd	Zumirez Dr	Fernhill Dr	30	31	30	85th percentile speed
38	Puerco Canyon Rd	РСН	1000' North of PCH	NP	31	25	Restricted sight distance from vertical and horizontal road curvature
39	Zumirez Dr	РСН	Kanan Dume Rd	NP	28	25	High collision rate
40	Rambla Pacifico	РСН	750' North of PCH	25	31	25	Restricted sight distance from vertical and horizontal road curvature

\* Based on the 2010 Collision Data on California State Highways Manual



## Public Safety Commission Agenda Report

То:	Chair Saul and Members	of the Public Safety Commission
Prepared by:	Arthur Aladjadjian, Public	Works Superintendent
Approved by:	Jim Thorsen, City Manag	ar fe)
Date prepared:	October 22, 2014	Meeting date: November 5, 2014
Subject:	Update on Projects Affe and City Streets	cting Traffic on Pacific Coast Highway (PCH)

<u>RECOMMENDED ACTION</u>: 1) Receive and file status updates on projects affecting traffic on PCH and City streets, including: a) PCH and Kanan Dume Road Intersection and Arrester Bed Improvements Project; b) PCH Bike Route Improvement Project; c) Fiscal Year 2014-2015 Street Maintenance; d) Bus Stop Enhancements; e) Caltrans maintenance work; and 2) provide questions to be asked during the City's biweekly conference call with Caltrans staff.

<u>DISCUSSION:</u> Below are the latest updates on the status of projects in and around Malibu that affect traffic and public safety on PCH and City streets:

- a) PCH and Kanan Dume Road Intersection and Arrester Bed Improvements Project The additional signage to enhance the new arrester bed improvements is scheduled to be installed and completed by middle of November. The truck escape lane is currently open.
- b) PCH Bike Route Improvement Project –The contractor continues to work on the bike lane shoulder improvements along the southbound shoulder of PCH between Morning View Drive and Busch Drive. The striping contractor has removed the existing edge striping within the project limits and installed temporary striping until the shoulder work is completed. Once the shoulder work is complete, the striping contractor will install the permanent edge striping and bike lane. The project is expected to be completed by December.
- c) Fiscal Year 2014-2015 Street Maintenance Project On Thursday, October 23, 2014, a preconstruction meeting was conducted with the contractor to discuss scope of

work, traffic control, scheduling, etc. Work includes pavement repairs and asphalt overlay on sections of Latigo Canyon Road and Corral Canyon Road, and slurry seal on Rambla Vista Road. Since the lowest bid is significantly lower than the total budget, the City Council approved additional funding to increase the project's scope of work to include additional pavement repairs and/or asphalt overlay.

- d) Bus Stop Enhancements Caltrans provided comments on the submitted plans by the City. Once the comments are addressed, the City will resubmit to Caltrans for their review and approval.
- e) Caltrans Maintenance Work According to Caltrans, they cleared vegetation around catch basins, cleaned inlets, and replaced center median paddles within City limits, including pothole repair near Big Rock area of PCH.

The Commission may provide staff with a list of questions to be asked during the City's biweekly conference call with Caltrans. Responses to those questions will be reported back to the Commission at its next regular meeting. There were no questions submitted during the October 1, 2014 Commission meeting.

Page 2 of 2

#### ATTACHMENTS: None.



# Public Safety Commission Agenda Report

То:	Chair Saul and Members of the F	Public Safety Commission
Prepared by:	Mary Linden, Executive Assistant	Mary And
Approved by:	Jim Thorsen, City Manage	)
Date prepared:	October 27, 2014	Meeting date: November 5, 2014
Subject:	Fireworks Policy Update	

<u>RECOMMENDED ACTION</u>: Receive and file update to Los Angeles County Fire Department policy regarding issuance of permits for fireworks shows in Malibu.

<u>DISCUSSION:</u> The City Manager recently met with representatives of the Los Angeles County Fire Department and Fire Prevention Office regarding community concerns related to fireworks shows off the coast of Malibu.

The Fire Department has confirmed that, effective immediately, all permits issued for fireworks shows in Malibu will stipulate that shows can start anywhere between 8:30 p.m. and 9:30 p.m. and that all shows must be concluded by 10:00 p.m.

Notifications of permits approved will continue to be forwarded to the City and, while that notification may include the proposed start time of the show, the City's notification to residents should prepare them that the show can start anywhere between 8:30 p.m. and 9:30 p.m., and will be concluded no later than 10:00 p.m.

The City Council may consider at a future date whether to impose further restrictions, such as establishing a maximum annual number of shows, City permit requirements, etc. If the City does adopt new restrictions, the Fire Department has agreed to adjust its policies to adhere to City ordinances.

ATTACHMENTS: None.





# Public Safety Commission Agenda Report

То:	Chair Saul and Members of the F	Public Safety Commission
Prepared by:	Mary Linden, Executive Assistant	nong Side
Approved by:	Jim Thorsen, City Manager	$) \circ 0 \circ$
Date prepared:	October 27, 2014	Meeting date: November 5, 2014
Subject:	Public Safety Agency Activity	

<u>RECOMMENDED ACTION</u>: Discuss recent Public Safety Agency activities and receive and file monthly activity reports from the County of Los Angeles Sheriff's Department, Fire Department and Lifeguard Division.

<u>DISCUSSION:</u> The City contracts with the County of Los Angeles for public safety services, including Sheriff, Fire and Lifeguard services. The attached reports summarizing those services are submitted to the Commission for review.

#### ATTACHMENTS:

- 1. County of Los Angeles Sheriff's Department Year to Date Crime Statistic Comparisons for the City of Malibu for the month of September 2014
- 2. Los Angeles County Fire Department Activities Report for September 2014
- 3. Los Angeles County Fire Department, Lifeguard Northern Section Activity Report for September 2014



# County of Los Angeles Sheriff's Department Headquarters

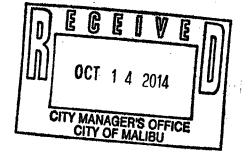


4700 Ramona Boulevard Monterey Park, California 91754-2169 (818) 878-1808

John B. Scott, Sheriff

October 8, 2014

Jim Thorsen, City Manager City of Malibu 23825 Stuart Ranch Road Malibu, CA 90265



Dear Mr. Thorsen:

Listed below are the year-to-date crime statistic comparisons for the City of Malibu for the month of September 2014.

#### I. CRIME STATISTICS

	CURRENT MTH	YTD 2014	YTD 2013	CHANGE
Homicide	0	0	0	0
Rape	1	5	1	4
Robbery				No. es
Armed	0	1	2	-1
Strong-Arm	1	2	5	-3
Assault	2	13	10	3
Burglary				100
Residential	0	27	42	-15
Business	0	19	10	9
Garage/Out-Building	2	14	12	2
Vehicle (locked)	4	74	107	-33
Theft				
Grand (\$950 +)	0	28	33	-5
Petty	4	39	37	2
Vehicle (unlocked)	6	38	31	7
Grand Theft Vehicle	1	12	23	-11
Arson	0	3	0	3
Domestic Violence Felony	0	0	1	1
Total Part I Crimes	21	275	314	-39
Percent Change				-12.4%
Domestic Violence Misdemeanor	4	10	19	-9

cc: Couscil, Mi PSC 11-5-14 agerdagele

**ATTACHMENT 1** 

-2-

Jim Thorsen, City Manager

#### II. NOTEWORTHY INCIDENTS

A resident from Palm Springs was arrested for robbery and residential burglary in the 6100 block of Via Escondido. The suspect pounded on the front door of the residence demanding to be let in and stated he wanted to speak with the victim's relative who used to live at the residence. The victim refused to open the door and the suspect entered the residence through an unlocked rear door. The suspect began to gather the victim's property when the victim confronted him. The suspect shoved the victim against a wall and fled when the victim said she called the police. (14-05142)

A Downey resident was arrested for residential burglary which occurred on 4/22/14 in the 3500 block of Las Flores Canyon. The victim's property was being sold by the suspect on Craig's List. (14-02121)

A resident of Los Angeles was arrested for aggravated assault in the 23300 block of Pacific Coast Highway. The other unknown suspect fled the area. The suspects assaulted the victim with their fists during a dispute and one of them threw a full beer can at the victim. The victim was transported to a nearby hospital for treatment. (14-80032)

A Ventura resident was arrested for aggravated assault in the 23000 block of Pacific Coast Highway. The victim was surfing when he collided with the suspect. The suspect grabbed the victim from behind and forced the victim under water for several seconds. The victim was treated at the scene by paramedics. (14-05263)

#### III. TRAFFIC

See attached.

IV. CRIME PREVENTION

See attached.

V. AGENDIZED CAR

See attached.

#### VI. JUVENILE INTERVENTION TEAM

See attached.

#### Jim Thorsen, City Manager

#### VII. ARREST STATISTICS

The numbers of arrests listed below are the most current available.

	YEAR TO DATE 2014			NT MONTH FEMBER
:	ADULT	JUVENILE	ADULT	JUVENILE
Criminal Homicide		O	• 0 · · ·	0
Forcible Rape	2	0	1	0
Robbery	2	0	1	0
Aggravated Assault	8	0	2	0
Burglary	7	0	1	0
Larceny Theft	10	0	1	0
Grand Theft Auto		0		0
Forgery	9	0	0	0
Fraud and NSF checks	2	0	0	0
Sex Offenses, Felonies	ō	Ö.	Ŏ	Ō
Sex Offenses, Misdemeanors	0	Ó	0	0
Non-Aggravated Assaults	-10	0	2	0
Weapon Laws	8	0	0 ·	0
Offenses Against Family	1	0	0	0
Narcotics	34	2	4	1
LiquorLaws	0	0	0	0
Drunk/Alcohol/Drugs	63	2	8	
Disorderly Conduct	0		0	0
Vagrancy Gambling	0	0	0	
Drunk Driving Vehicle/Boat	88		9	0
Vehicle/Boating Laws	271	2	28	A A
Vandalism	7	Ō	· 0 ·	0
Warrants	239	Ō	23	Ö.
Receiving Stolen Property	5	1	1	0
Federal Offenses W/O Money	0 1	O(	0	0
Federal Offenses With Money	· 0	0	0	0
Felonies: Miscellaneous	- 7	1		0
Misdemeanors, Miscellaneous	101	0	18	0
ARREST TOTALS	871	9	100	3

Sincerely,

JOHN L. SCOTT, SHERIFF

Patrick S. Davoren, Captain Malibu/Lost Hills Station

COUNTY OF LOS ANGELES

## SHERIFF'S DEPARTMENT

OFFICE CORRESPONDENCE

DATE October 09, 2014 FILE NO.

#### FROM: TUI O. WRIGHT, SERGEANT MALIBU/LOST HILLS STATION

#### TO: PATRICK S. DAVOREN, CAPTAIN MALIBU/LOST HILLS STATION

#### SUBJECT: MALIBU RESERVE HOURS FOR SEPTEMBER

Reserve Deputies assigned to Malibu/Lost Hills Station provide a variety of functions within each of our contract cities. In addition to hours deployed in the field, additional administrative hours are included. These administrative hours include such things as critical training, report writing, court appearances, and other reserve staff management activities in support of field deployment. Below are the hours dedicated to the City of Malibu:

Uniform Patrol	241
Malibu Search and Rescue	14
Administrative Support	<u>408</u>
TOTAL	663

#### **NOTABLE ACTIVITIES:**

#### 09-12-14

The Malibu Search and Rescue Team responded to Escondido Falls regarding an injured climber.

#### 09-21-14

The Malibu Search and Rescue Team responded to Rambla Pacifico regarding a vehicle over the side.

-5-



## Los Angeles County Sheriff's Department Malibu / Lost Hills Station

Consolidated Contract City Traffic Report City of Malibu September 2014

				Bepte	mber 2014
COLLISION SUMMARY	This Month	Month Year Prior	Total YTD	Total Prior YTD	Change +/-
Total Collisions - Excluding Private Property	42	43	353	320	+33
Fatal Collisions	· 0	0	2	3	-1
Injury Collisions	20	15	133	91	+42
Property Collisions	22	28	216	226	-10
Private Property Collisions	3	5	46	40	+6
DUI Collisions with Injuries	2	1	6	7	-1
DUI Collisions with Property Damage	. 0	2	13	14	-1
Total Pedestrian Collisions	1	0	14	8	+6
Pedestrians Killed	0	0	2	3	-1
Pedestrians Injured	1	0	14	6	+8
Total Hit & Run Collisions	5	7	44	61	-17
Hit & Run Fatalities	0	0	0	1	1
Hit & Run Injuries	2	3	5	13	-8
Hit & Run Property Only	3	4	39	48	-9
CITATION SUMMARY	This Month	Month Year Prior	Total YTD	Total Prior YTD	Change +/-
Traffic Total	1629	1804	20359	18997	+1362
Hazardous Violations	594	918	6714	8855	-2141
Non-Hazardous Violations	246	183	3151	1764	+1387
Parking Violations	780	692	10406	8296	+2110
DUI Arrests	9	11	88	82	+6

## L.A. County Sheriff's Department Lost Hills & Malibu Station

## **Detailed Citation Report**

From: <u>9/1/2014</u>

## To: <u>9/30/2014</u>

#### City: MALIBU

Category	Quantity 319
Excessive Speed Citations	319
Excessive Speed Violations	
Signs and Signals Citations	15
Signs and Signals Violations	15
Unsafe Turning Citations	107
Unsafe Turning Violations	107
Failure to Yield Citations	7
Failure to Yield Violations	7
Child Restraint Citations	0
Child Restraint Violations	0
Safety Belt Citations	1
Safety Belt Violations	1
DUI Cites	9
DUI Arrests	0
Actual DUI	9
Other Hazardous Citations	95
Other Hazardous Violations	172
Non-Hazardous Citations	246
Non-Hazardous Violations	362
Total Hazardous Citations	594
Total Hazardous Violations	620
Pedestrian Citations	4
Pedestrian Violations	4
Bicycle Citations	··· 0 ··
Bicycle Violations	0
Financial Responsibility	79
Radar Cites	313
Parking Cites	0
Total Hazardous Double Stat	595
Total Citations	840
Total Violations	982

-7-

#### L.A. County Sheriff's Department Lost Hills & Malibu Station

· 8 -

#### Monthly Traffic Collision Report

10/10/2014 City of MALIBU

Date Range Reported: 9/1/2014 to 9/30/2014

#### Collisions **Total Non-Injury Collisions** 22 20 **Total Injury and Fatal Collisions** Total Collisions (Injury + Non-Injury) 42 **DUI Collisions** Number of DUI Collisions with Fatalities 0 Number of DUI Collisions with Injuries 2 Number of DUI Collisions Involving Property Damage 0 **Total Number of DUI Collision Deaths** 0 2 Total Number of DUI Collision injuries 2 **Total Number of DUI Collisions Total Actual Number of DUI Arrests** 9 **Non-DUI Collisions** 0 Number of Non-DUI Collisions with Fatalities Number of Non-DUI Collisions with Injuries 18 22 Number of Non-DUI Collisions Involving Property Damage **Total Number of Non-DUI Collision Deaths** 0 25 Total Number of Non-DUI Collision injuries Vehicle/Pedestrian Collisions Number of Vehicle/Pedestrian Collisions with Fatalities 0 Number of Vehicle/Pedestrian Collisions with Injuries 1 **Total Number of Pedestrian Fatalities** 0 **Total Number of Pedestrian Injuries** 1 **Vehicle/Bicycle Collisions** Number of Vehicle/Bicycle Collisions with Fatalities 0 Number of Vehicle/Bicycle Collisions with Injuries 4 **Total Number of Vehicle/Bicycle Collision Fatalities** 0 5 Total Number of Vehicle/Bicycle Collision Injuries

#### **Hit & Run Collisions**

Total Number of Hit & Run Fatalities	0
Total Number of Hit & Run Injuries	2
Total Number of PDO Hit & Run Collisions	3

#### **Traffic Citations**

Total Number of Radar Citations Issued	313
Total Number of Bicycle Citations Issued	0
Total Number of Pedestrian Citations Issued	4
Total Number of Safety Belt Citations Issued	1
Total Number of Child Restraint Citations Issued	0
Total Number of Financial Responsibility Citations Issued	79
Total Number of Hazardous Citations Issued	594
Total Number of Non-Hazardous Citations Issued	246
Total Number of Citations Issued	840

#### **Parking Citations**

Total Number of Parking Citations Issued

#### **Miscellaneous**

Child in Passenger Seat or Belts, Number of Fatalities Child in Passenger Seat or Belts, Number of Injuries Child Not in Passenger Seat or Belts, Number of Fatalities Child Not in Passenger Seat or Belts, Number of Injuries Number of Code 3 or Pursuit Collision Fatalities Number of Code 3 or Pursuit Collision Injuries Number of Patrol Vehicle Rear-End Collisions with Amber On

Enforcement Index

Enforcement Index

29.7

2

0

-9-

### L.A. County Sheriff's Department Lost Hills & Malibu Station Monthly Traffic Safety Management Report

City of MALIBU Date Range Reported: 9/1/2014 to 9/30/2014

Total No. of Collisions: 42 Injury: 20 Non-Injury: 22 Fatal: 0 Private Property: 3

Total No. of Citations: 840 Hazardous Cites: 594 Non-Hazardous Cites: 246

## **Collisions by Reporting Districts**

<b>Reporting District</b>	<u>No.</u>	Location
1010		
	3	at Separate Locations
1011	i.	
	2	at Separate Locations
1012		
	4	at Kanan Dume Rd and Pacific Coast Hwy
	2	at Busch Dr and Pacific Coast Hwy
	. 2	at Meadow Ct and Pacific Coast Hwy
	1	at Morning View Dr and Pacific Coast Hwy
1013		
	4	at Separate Locations
1014		
	2	at Corral Canyon Rd and Pacific Coast Hwy
	6	• at Separate Locations
1015		
	. 2	at Malibu Canyon Rd and Pacific Coast Hwy
		at Pacific Coast Hwy and Serra Rd
	1	at 22601 Pacific Coast Hwy and Private Property
1016		
\$		at Las Flores Canyon Rd and Pacific Coast Hwy
		at Pacific Coast Hwy and Rambla Pacifico
	2	at Pacific Coast Hwy and Sweetwater Canyon Rd
1017		· ·
	3	at Las Flores Canyon Rd and Pacific Coast Hwy
1018		
	2	at Big Rock Dr and Pacific Coast Hwy

**Collision Occurred Most Frequently On:** 

Street Name

**Number of Collisions** 

Pacific Coast Hwy	34	
5 at	Las Flores Canyon Rd	
4 at	Kanan Dume Rd	
3 at	Malibu Canyon Rd	
2 at	Big Rock Dr	
2 at	Busch Dr	
2 at	Meadow Ct	
2 at	Rambla Pacifico	
2 at	Sweetwater Canyon Rd	
2 at	Trancas Canyon Rd	
10 at	at Separate Locations	
<b>Birdview Av</b>	· 1	
1 at	Bluewater Rd	
Corral Canyon Rd	1	
1 at	Pacific Coast Hwy	
Decker Rd	1	
1 at	Pacific Coast Hwy	
Heathercliff Rd	1	
1 at	Dume Dr	
Serra Rd	1	
1 at	Pacific Coast Hwy	

## Primary Collision Factors:

<b>Violations</b>	Description N	umber of Collisions
22350	Unsafe Speed	16.
21703	Following Too Closely	9
21658A	Unsafe Lane Change	4
		3
23152A	DUI	2
22106	Starting Or Backing Unsafely	2
21801A	Left Turns, Failure To Yield	2
22517	Vehicle Doors	1
22107	Unsafe Turn / Failure To Maintain Straight Cou	irse 1
22100B	Left Turn	1
21651A	Divided Highway	1

## Violations Most Frequently Cited:

<u>Violations</u>	Description	Number of Citations
22350	Unsafe Speed	317
22101D	Markings Or Signs For Turning	98
16028A	No Insurance	79
17.12.320	Drinking On Beach	79
12500A	Unlicensed Driver	62

-11-

	4000A1	Registration Required	42
	5200A	Display Of License Plates	30
	146011A	Drivers Lic. Suspended	28
	23123A	Adult Using Hand Held Cell Phone	27
	5204A	License Plate Registration Tabs Expired	27
	2818	Traverse Flare Pattern At Accident Scene	22
	24252A	Required Lighting	13
	27151A	Modified Exhaust	13
	21461A	Official Traffic Sign Or Signal	11
	26708A1	Obstructed View	11
	231235a	Texting While Driving	9
	12951A	Drivers License, Not In Possession	7
	23152B	DUI, .08	7
	21651A1	Divided Highway	6
	22107	Unsafe Turn / Failure To Maintain Straight Course	6
	4454A	Registration Card, Not In Vehicle	6
	21658A	Unsafe Lane Change	5
	14600A	Change Of Address	3
	146012A	Drivers Lic. Suspended/Revoked	3
	17.12.290	Dog On Beach	3
	21651A	Divided Highway	3
	21651A2	Divided Highway	3
•	21703	Following Too Closely	3
	21801A	Left Turns, Failure To Yield	3
	21955	Pedestrians-Jaywalking	3
	21453A	Red Signal, Failure To Stop	2
	214605C	Two-Way Traffic Left Turn Lane	2
	21750	Overtaking Vehicle On Left	2
	21806A1	Emergency Vehicles, Other Driver Yield	2
	22349A	Maximum Speed Limit Over 65 Mph	2
	22526A	Blocking Intersection	2
	23152A	DUI	2
	23223A	Alcohol, Open-Driver	2
	26101	Modified Devices	2
	26709A	Rear View Mirror	2
	4462B	Evidence Of Registration, Wrong Vehicle	2
	5201B	License Plate Covered	2
	12500B	License Type Improper	1
	17.12.370	Fire Prohibited On Beach	1
	17.12.390		1
	21453C	Red Arrow, Failure To Obey	1
	21460A	Double Lines, Driving To The Left	1
	21650	Right Half Roadway	1
	21752A	Driving Left Of Center	1
	21801B	Failure To Yield	1
	21809A	Safely Pass Emergency Vehicle	1

21950A	Crosswalks	1		-13-
21954A	Pedestrians-Yield	1		
221005	U-Turn	1	·	
22100B	Left Turn	1		
22102	U-Turn In Business District	1		
22450A	Failure To Stop At S T O P Sign	1		
23112A	Litterbug	1		с. 
23222A	Alcohol, Possession	1		
23222B	Marijuana, Possession	1	•	
24409B	Failure To Dim	1		
24600E	Taillamps	1		
24603B	Stoplamps	1		
26708A2	Material Obstructing Drivers View	1		
26710	Defective Windshield	1 .		
27007	Outside Speakers	1		
27150A	Mufflers	1		
27315D	Safety Belt Violation (Pre 2002)	1		
27600	Mudguards Required	1		
52011C	Erase Reflective Coating From Plate	1		
5201A	License Plates, Not Attached Properly	1		

## Collisions Involving Pedestrians: 1

#### Most Frequent Violations

21954A		1	
21955		3	
Total Pedestrian Related Citations	• .	4	

4

## Collisions Involving Bicyclists: 4

#### Most Frequent Violations

## L.A. County Sheriff's Department

### Lost Hills & Malibu Station

#### **Collision Report Summary**

10/10/2014 Date Range Reported: 9/1/14 - 9/30/14 Total Number of Collisions: 42 Total Numberof Persons Injured 27 Total Number of Persons Killed: 0

-14-

Page 1

Report#	Date	Time	Location	Dist.	Dir.	Type of Collision	Motor Veh. Involved With	Dir. of Travel 1	Movement Prec. Coll. 1	Dir. of Travel 2	Movement Prec. Coll. 2	PCF	lnj.	Kil.
914-04879- 1014-471	9/1/14	00:15	Pacific Coast Hwy & Puerco Canyon Rd	20'	East	Broadside	Other Motor Vehicle	South	Making U Turn	East	Proceeding Straight	Auto R/W Violation	1	0
914-04898- 1014-471	9/1/14	18:01	Pacific Coast Hwy & Corral Canyon Rd	2640'	South	Rear-End	Other Motor Vehicle	South	Proceeding Straight	South	Proceeding Straight	Unsafe Speed	1	0.
914-04910- 1011-250	9/2/14		30745 Pacific Coast Hwy & Private Property	0'	In Int.	Rear-End	Parked Motor Vehicle	West	Backing	South	Parked	Other Improper Driving	0	0
914-04916- 1014-471	9/2/14	17:25	Pacific Coast Hwy & John Tyler Dr	0'	in Int.	Broadside	Other Motor Vehicle	East	Making Left Turn	North	Proceeding Straight	Improper Turning	2	0
914-04918- 1013-242	9/2/14	17:50	Birdview Av & Bluewater Rd	528'	West	Head-On	Other Motor Vehicle	West	Proceeding Straight	East	Proceeding Straight	Driving Under Influence	1	0
914-04930- 1017-472	9/3/14	13:30	Pacific Coast Hwy & Las Flores Canyon Rd	0'	In Int.	Rear-End	Other Motor Vehicle	North	Proceeding Straight	North	Stopped In Road	Unsafe Speed	0	0
914-04941- 1010-472	9/4/14	03:30	Decker Rd & Pacific Coast Hwy	3168'	North	Hit Object	Fixed Object	North	Proceeding Straight	·		Unsafe Speed	0	0
914-04946- 1012-471	9/4/14	12:52	Pacific Coast Hwy & Morning View Dr	191'	West	Sideswipe	Bicycle	East	Other	East	Proceeding Straight	Other Hazardous Movement	1	0
914-05009- 1016-472	9/7/14	16:45	Pacific Coast Hwy & Las Flores Canyon Rd	<b>O'</b>	In Int.	Rear-End	Other Motor Vehicle	East	Proceeding Straight	East	Proceeding Straight	Following Too Closely	0	0
914-05017- 1014-471	9/8/14	08:30	Pacific Coast Hwy & Latigo Canyon Rd	21'	West	Rear-End	Other Motor Vehicle	East	Changing Lanes	East	Stopped In Road	Unsafe Speed	1	0
914-05042- 1013-472	9/9/14	10:01	Heathercliff Rd & Dume Dr	203'	North	Rear-End	Other Motor Vehicle	West	Proceeding Straight	West	Stopped In Road	Following Too Closely	0	0
914-05046- 1015-472	9/9/14	12:26	Pacific Coast Hwy & Malibu Canyon Rd	0'	In Int.	Rear-End	Other Motor Vehicle	East	Proceeding Straight	East	Stopped In Road	Following Too Closely	0	0

15-								•		·		P	age	2
Report#	Date	Time	Location	Dist	Dir.	Type of Collision	Motor Veh. Involved With	Dir. of Travel 1	Movement Prec. Coll. 1	Dir. of Travel 2	Movement Prec. Coll. 2	PCF	inj.	Kil.
914-05050- 1013-255	9/9/14	12:36	Pacific Coast Hwy & Winding Wy E	258'	East	Rear-End	Other Motor Vehicle	South	Proceeding Straight	South	Slowing/Stoppi ng	Following Too Closely	2	0
914-05058- 1012-471	9/9/14	16:11	Pacific Coast Hwy & Kanan Dume Rd	40'	East	Rear-End	Other Motor Vehicle	North	Proceeding Straight	North	Stopped In Road	Following Too Closely	1	0
914-05056- 1016-472	9/9/14	16:18	Pacific Coast Hwy & Las Flores Canyon Rd	0'	In Int.	Sideswipe	Other Motor Vehicle	West	Proceeding Straight	West	Proceeding Straight	Unsafe Lane Change	0	0
914-80035- 1017-472	9/11/14	08:00	Pacific Coast Hwy & Las Flores Canyon Rd	0'	In Int.	Broadside	Other Motor Vehicle	East	Making Left Turn	West	Proceeding Straight	Auto R/W Violation	0	0
914-05076- 1015-255	9/11/14	15:43	Pacific Coast Hwy & Malibu Canyon Rd	0'	In Int.	Rear-End	Other Motor Vehicle	West	Proceeding Straight	West	Stopped In Road	Unsafe Speed	1	0
914-05112- 1014-472	9/13/14	11:15	Pacific Coast Hwy & Paradise Cove Rd	15'	West	Rear-End	Other Motor Vehicle	East	Proceeding Straight	East	Stopped In Road	Unsafe Speed	0	0
914-05113- 1011-471	9/13/14	11:25	Pacific Coast Hwy & Trancas Canyon Rd	5808'	North	Rear-End	Other Motor Vehicle	North	Making Right Turn	North	Proceeding Straight	Improper Turning	1	0
914-05120- 1016-471	9/13/14	17:30	Pacific Coast Hwy & Rambla Pacifico	2112'	North	Rear-End	Other Motor Vehicle	South	Proceeding Straight	South	Proceeding Straight	Unsafe Speed	1	0
914-05121- 1012-472	9/13/14	18:15	Pacific Coast Hwy & Busch Dr	20'	West	Rear-End	Other Motor Vehicle	East	Proceeding Straight	East	Stopped In Road	Unsafe Speed	0	0
914-05132- 1010-471	9/14/14	09:30	Pacific Coast Hwy & Trancas Canyon Rd	100'	West	Broadside	Bicycle	South	Making U Turn	East	Proceeding Straight	Wrong Side of Road	1	0
914-05140- 1012-471	9/14/14	15:41	Pacific Coast Hwy & Busch Dr	528'	West	Rear-End	Other Motor Vehicle	East	Proceeding Straight	East	Stopped In Road	Following Too Closely	5	0
914-05163- 1012-471	9/15/14	13:25	Pacific Coast Hwy & Kanan Dume Rd	270'	South	Rear-End	Other Motor Vehicle	North	Proceeding Straight	North	Stopped In Road	Following Too Closely	1	0
914-05200- 1018-472	9/17/14	10:34	Pacific Coast Hwy & Big Rock Dr	2112'	South	Sideswipe	Other Motor Vehicle	North	Proceeding Straight	South	Proceeding Straight	Unsafe Lane Change	0	0
914-05307- 1012-472	9/17/14	18:00	Pacific Coast Hwy & Kanan Dume Rd	25'	North	Rear-End	Other Motor Vehicle	South	Proceeding Straight	South	Stopped In Road	Other Improper Driving	Ö	0
914-05222- 1018-471	9/18/14	12:53	Pacific Coast Hwy & Big Rock Dr	4224'	South	Rear-End	Bicycle	South	Proceeding Straight	South	Slowing/Stoppi ng	Unsafe Speed	2	0
914-05225- 1015-472	9/18/14	16:20	22601 Pacific Coast Hwy & Private Property	0'	In Int.	Broadside	Other Motor Vehicle	West	Backing	North	Proceeding Straight	Other Improper Driving	0	0

10												••	-90	•	
ି Report#	Date	Time	Location	Dist.	Dir.	Type of Collision	Motor Veh. Involved With	Dir. of Travel 1	Movement Prec. Coll. 1	Dir. of Travel 2	Movement Prec. Coll. 2	PCF	lnj.	Kil.	
914-05254- 1016-471	9/19/14	17:25	Pacific Coast Hwy & Sweetwater Canyon Rd	34'	West	Rear-End	Other Motor Vehicle	West	Proceeding Straight	West	Proceeding Straight	Following Too Closely	1	0	
914-05289- 1010-250	9/21/14	18:30	Pacific Coast Hwy & Broad Beach Rd (W)	2'	North	Other	Parked Motor Vehicle	North	Backing	North	Parked	Unsafe Starting or Backing	0	0	
914-05293- 1016-250	9/21/14	19:45	Pacific Coast Hwy & Rambla Pacifico	200'	North	Rear-End	Other Motor Vehicle	North	Proceeding Straight	South	Stopped In Road	Driving Under Influence	1	0	
914-05298- 1017-250	9/22/14		Pacific Coast Hwy & Las Flores Canyon Rd	5280'	East	Sideswipe	Parked Motor Vehicle	West	Proceeding Straight	West	Parked	Unsafe Speed	0	0	
914-05324- 1014-250	9/22/14	22:15	Corral Canyon Rd & Pacific Coast Hwy	25'	North	Vehicle - Pedestrian	Pedestrian	South	Proceeding Straight	South	Other	Unsafe Lane Change	1	0	
914-05331- 1012-472	9/23/14	18:30	Pacific Coast Hwy & Meadow Ct	150'	South	Rear-End	Other Motor Vehicle	North	Proceeding Straight	North	Slowing/Stoppi ng	Unsafe Speed	1	0	
914-05330- 1012-472	9/23/14	18:30	Pacific Coast Hwy & Meadow Ct	150'	South	Rear-End	Other Motor Vehicle	North	Proceeding Straight	North	Slowing/Stoppi ng	Unsafe Speed	0	0	
914-05342- 1012-472	9/24/14	10:45	Pacific Coast Hwy & Kanan Dume Rd	0'	In Int.	Rear-End	Other Motor Vehicle	West	Proceeding Straight	West	Stopped in Road	Unsafe Speed	0	0	
914-05345- 1015-472	9/24/14	15:14	Pacific Coast Hwy & Serra Rd	300'	East	Rear-End	Other Motor Vehicle	East	Slowing/Stoppi ng	East	Stopped In Road	Following Too Closely	0	0	
914-05384- 1016-472	9/26/14	15:45	Pacific Coast Hwy & Sweetwater Canyon Rd	750'	South	Rear-End	Other Motor Vehicle	South	Proceeding Straight	South	Stopped In Road	Unsafe Speed	0	0	
914-05404- 1013-472	9/27/14	12:30	29201 Heathercliff Rd & Private Property	0'	In Int.	Broadside	Other Motor Vehicle	North	Backing	East	Proceeding Straight	Unsafe Starting or Backing	0	0	
914-05406- 1014-471	9/27/14	15:40	Pacific Coast Hwy & Malibu Canyon Rd	0'	In int.	Broadside	Bicycle	South	Proceeding Straight	South	Making Right Turn	Unsafe Speed	1	0	
914-05422- 1015-472	9/28/14	14:43	Serra Rd & Pacific Coast Hwy	50'	North	Sideswipe	Other Motor Vehicle	North	Changing Lanes	North	Proceeding Straight	Unsafe Lane Change	0	0	
914-05437- 1014-472	9/29/14	09:30	Pacific Coast Hwy & Sea Vista Dr	0'	In Int.	Rear-End	Other Motor Vehicle	West	Proceeding Straight	West	Making Right Turn	Unsafe Speed	0	0	
												and the second			

Page 3

-9

### COUNTY OF LOS ANGELES SHERIFF'S DEPARTMENT

"A Tradition of Service" OFFICE CORRESPONDENCE

#### DATE: 10-11-2014

FROM:

Brad Johnson, Traffic Sergeant Malibu/Lost Hills Station TO: Patrick S. Davoren, Captain Malibu/Lost Hills Station

SUBJECT: September Motor Activity Report City of Malibu

During the month of September the motorcycle officers wrote 533 citations. The citations break down into the following categories:

Unsafe Speed	254
Other Hazard	38
Other Non-Hazard	130
Unsafe Turning	99
Signs and Signals	8
Safety Belt	1
Failure to Yield	3

#### PDB:DHH:



COUNTY OF LOS ANGELES

## SHERIFF'S DEPARTMENT LOST HILLS STATION



Agoura Hills . Calabasas . Westlake Village . Malibu . Hidden Hills

### SHERIFF'S TEEN TRAFFIC OFFENDER PROGRAM 1-877-310-STOP (7867)

#### September 2014 activities report for the city of Malibu.

In the month of September, there were 7 dangerous drivers reported to the STTOP Program.

STTOP letter sent to the registered owner, re: road rage on Pacific Coast Highway. STTOP letter sent to the registered owner, re: speeding on Pacific Coast Highway. STTOP letter sent to the registered owner, re: fail to stop at stop sign on Malibu Rd. STTOP letter sent to the registered owner, re: speeding on Morning View Rd. STTOP letter sent to the registered owner, re: speeding and racing on Pacific Coast Highway.

STTOP letter sent to the registered owner, re: littering cigarettes on Malibu Canyon. STTOP letter sent to the registered owner, re: littering cigarettes on Corral Canyon.

#### **Telephone contact:**

5 telephone contacts from registered owners (parents), re: letter received, parents will counsel children re: dangerous driving.

2 contacts at driver's residences, counseled drivers and explained the dangers of dangerous driving.

#### **Events:**

Attended a meeting in Malibu regarding the upcoming toy drive.

Delivered and picked up the STTOP "Crash Car Trailer" to Pitchess Detention Center Fleet Mechanics, to be serviced.

Attended multiple meetings with other agencies regarding the upcoming teen distracted driver press conference.

Attended the "Fiesta" in Hidden Hills, with the STTOP "Crash Car Trailer".

Attended meetings at Agoura and Malibu High School, regarding the two upcoming "Every 15 Minute" Programs.

Attended the local schools and monitored traffic issues.

The STTOP "Bike City" and "Crash Car Trailer" are scheduled to be out at numerous community events for 2014.

U

#### COMMUNITY RELATIONS REPORT FOR SEPTEMBER, 2014

-20-

#### Deputy Mike Woodard

#### CITY OF MALIBU

- 1. Attended weekly "Coffee with a Deputy" at the Malibu Kitchen. "Coffee with a Deputy" allows the Malibu community the opportunity to meet with their local law enforcement agency in a casual setting and have an open discussion on local matters.
- 2. Continued coordination of the station volunteer program. Consisting of; conducting interviews, reviewing applications, conducting background checks, live scan fingerprinting, preparing temporary and permanent ID cards, job placement and training.
- 3. Spoke to citizens via phone and in the station lobby regarding community and crime prevention related issues or questions, i.e., frequency of crimes, statistical information, etc.
- 4. Reviewed, conditioned, approved & faxed City of Malibu and LA County Beaches & Harbors temporary use permits.
- 5. Prepared 3<sup>rd</sup> quarter volunteer program hours report for Sheriff's Department volunteer coordinator.
- 6. Met with Malibu VOP team to go over needs. Scheduled VOP meeting for October14th at city Hall.
- 7. Attended crime prevention meeting for volunteer coordinators at ALADS headquarters.

#### COUNTY OF LOS ANGELES

### SHERIFFS DEPARTMENT

#### OFFICE CORRESPONDENCE

#### DATE : 10-08-14

#### FROM: DEPUTY MICHAEL TREINEN

#### **TO: CAPTAIN PATRICK DAVOREN**

SUBJECT: MALIBU SPECIAL ASSIGNMENT ACTIVITY REPORT- SEPTEMBER 2014

- Made daily patrol checks of Legacy Park, and wrote several citations for alcohol related offenses.
- Made daily patrol checks of the Malibu Colony Plaza due to requests of management.
- Arrested several transients regarding outstanding warrants.
- Made daily patrol checks of the Malibu Labor Exchange.
- Made several arrests and wrote several citation related to the illegal camping ordinance in the City of Malibu.



# Sheriff's Station

JOHN L. SCOTT, Sheriff

# **Community Crime Prevention Tips**

### HALLOWEEN SAFETY POINTERS FOR PARENTS

Halloween may be a fun holiday for kids, but for parents, trick-or-treat time can be a little tricky. Concerns about children's safety — whether they are out in the neighborhood or back home with bountiful bags of

goodies — can darken the day more quickly than a ) black cat. But not to worry! Following a few

Halloween safety tips will be a "howling" good time

for all.

Make sure your kids DRESS UP SAFELY

Check that the costumes are flameretardant so the little ones aren't in danger near Burning jack-olanterns and other fire hazards.

Keep costumes short to prevent trips, falls, and other bumps in the night.

▶ Try make-up instead of a mask. Masks can be hot and uncomfortable and, more importantly, they can obstruct a child's vision — a dangerous thing when kids are crossing streets and going up and down steps.

Make sure kids wear light colors or put reflective tape on their costumes.

Trick-or-treaters
always should be in
groups so they

aren't a tempting target for reallife goblins. Parents should accompany young children.

MAKE TRICK-OR-TREATING TROUBLE FREE

Make sure older kids trick-ortreat with friends. Together, map out a safe route so parents know where they'll be. Tell them to stop only at familiar homes where the outside lights are on.

Try to get your kids to trick-ortreat while it's still light out. If it's dark, make sure someone has a flashlight and pick well-lighted streets.

Make sure kids know not to enter strangers' cars.

-22-

#### COMMUNITY TIPS CONTINUED

Consider this

Parents and kids can

avoid trick-or-treating

troubles entirely by

organizing a

Halloween costume

party with treats,

games, contests,

music, scary stories,

and much more.

Make your Halloween

party the place to be! Schools, fire stations, libraries, or civic groups in many communities organize "haunted houses" and other festivities for families.

#### TREATS

Kids need to know not to eat their treats until they get home. One way to keep trick-ortreaters from digging in while they're still out is to feed them a meal or substantial snack beforehand.

- 2 -

 Check out all treats at home in a well-lighted place.

What to eat? Only unopened candies and other treats that are in original wrappers. Don't forget to inspect fruit and homemade goodies for anything suspicious. By all means, remind kids not to eat every-thing at once or they'll be feeling pretty ghoulish for awhile.

Halloween can be a lot of fun for parents and kids alike - if everybody remembers the tricks and the treats of playing it safe.

# DRESSED UP AND DANGEROUS?

Halloween blood and gore are harmless stuff for the most part. But sometimes dressing up as a super hero, a scary monster, or an alien from outer space - coupled with the excitement of Halloween brings out aggressive behavior. Even fake knives, swords, guns, and other costume accessories can hurt people. If these objects are part of a child's costume, make sure they are made from cardboard or other flexible materials. Better yet, challenge kids to create costumes that don't need "weapons" to be scary and fun.

If you have any questions, please contact Deputy Mike Woodard at 818-878-5506.

A Tradition of Service

-23-

#### LOST HILLS JUVENILE INTERVENTION UNIT ACTIVITY REPORT FOR SEPTEMBER 2014 MALIBU

#### SCHOOL ISSUES

We attended 4 hours of CPR training.

We attended 4 hours of At Risk Student Identification Training sponsored by JRIC.

We addressed the Chatsworth Office of D.C.F.S. re: L.A.S.D. procedures and communication.

#### **INTERVENTIONS**

There were no interventions held in Malibu this month.

#### C. COMMUNITY / CRIMINAL ISSUES

1. We conducted a monthly parental resource class at Lost Hills Sheriff's Station. This program was developed by our unit and is designed to educate parents about: 1) The current trends in juvenile behavior and delinquency, 2) Alcohol/narcotic awareness and recognition, 3) School policy and campus issues, 4) Gang awareness and negative peer relations, 5) Parental rights and responsibilities and, 6) Parental responses to incorrigible and/or delinquent behavior. We also address the specific concerns relating to the minor's behavior. We educate the minor and their parents of possible criminal behavior and the legal consequences. We offer suggestions and make recommendations to improve the minor's quality of life.

2. Spoke with numerous citizens and parents who called to question various juvenile concerns and issues in the community. We also provide the parents with various juvenile resource programs within our community.

3. We met with the Sylmar Juvenile Court District Attorney regarding the investigation and filing of criminal charges against juvenile offenders.

4. Met with Captain Pat Davoren throughout the month in order to keep him up to date regarding our units investigations and current juvenile issues within our city.

5. Entered juveniles into the Juvenile Automated Index system for various violations.

6. Made court appearances to testify as witnesses on the part of the People of the State of California and attended court proceedings in cases generated from the City of Malibu. We also investigated, prepared, and filed cases with the District Attorney's office. We additionally assisted other investigators in the preparation of cases for court.

7. We met with station narcotic detectives on a regular basis to exchange information regarding juvenile and drug related issues. We have worked with the narcotic detectives on several narcotic cases directly and indirectly involving juveniles.

8. Handled the processing and follow-up of various juvenile referrals brought to the attention of this unit (i.e., Juvenile Information Forms, Field Interview Cards, Juvenile Automated Index, and citations for various juvenile contacts with uniform personnel).

9. Conducted our normal checks of juvenile problem areas in the city during weekend evenings and responded to juvenile related calls for service.

10. The Juvenile Intervention Team assisted the COPS Team with Parole Compliance checks in Malibu, Topanga, Calabasas and Westlake Village.

11. Updated the Gang Book and briefed the captain on criminal activity trends.

12. Assisted patrol with the booking of a Malibu High student possessing pot.

13. Drug tested a Malibu High student in our office.

- "F

 $\sim 3^{\circ}$ 

Receiving Bur/Star: NPD/MACIBU/LOST	- HILLS	Report Date 9/16/1	4 Time: 290'2	sc#236535
Investigating Bur/Stn/Fat: MAUBV/LOST	- HILLS	URN #:	¢ .	IAB #:
Received a Communication	Burning	l Cair Alina		Spraige Completing
Mail In Person Telephone 800 Line E-Mail/Fax Website		ll copies to Unit Cmdr) Search, or Arrest	Neglect of Duty Operation of Vehicles Off Duty Conduct Harassment Discrimination Other	Policy/Procedures Response Time Traffic Citation Other
Last Name: FROST	First Name: C	HRISTOPHE	MI:	Sex: M Age: A Race:
Last Name: FROST Residence: 23825 STUART	- RANCH RO	City:		$\begin{array}{c c} State: & Zip: \\ C A & Q & Q & T \end{array}$
Home Phone:	Work Phone:		Cell Phone: 310 - 72	1- (22)
Home E-Mail Address:	·····	Work E-Mail Addr		-1-6881
Third Party: Yes 🗌 No 🕱 Preset	nt at Incident: Yes 🗙 No 🗀			· · · · · · · · · · · · · · · · · · ·
Has any member of this Department attempted to discourage you in If Yes, Who?	any way from bringing this matter to the	attention of the Department?	Yes	] Nº 🕱
		nami (Fundkameri)		
Last Name:	First Name:		MI:	Sex: Age: Race:
Residence:		City:	······································	State: Zip:
Home Phone:	Work Phone:		Cell Phone:	
Home E-Mail Address:	· · · · · · · · · · · · · · · · · · ·	Work E-Mail Add	ress:	
		La an in Shannan		
Date: 9/15/14 Time: 0830		MALIBU		RD:
Location/Address: TRANCAS CAN	YON / PACIFIC	COAST H	GHWAY	
KIP FROST SAD D	EPVTY MEVER	S WAS E	XTREMELY PRO	FESSIONAL
WHILE CONDUCTING AN	INVESTIGATIO	J. HE SAID	BEDVTY MEYER	RS SETS AN
EXAMPLE TO BE EMUL	ATED BY OTHE	R DEPUTIE	<u>.</u>	See Attached
Was a Supervisor Present? Yes 🗆 No 🕅 🔒	st Name:	First Name:	MI: Rank:	Employee #:
Last Name: First	Name: MI:			
Residence:		Race: Sex:	Home Phone:	Work Phone:
	Ci	<b>.</b>	State: Zip:	Cell Phone:
Home E-Mail Address:		Work E-Mail Addr	ess:	
Last Name: MEYERS	First Name:	MI: T	Vork Phone: 770 Por	Height: Weight:
Employee #: Unit of Assignment:	Work Assignment (Upit #, Mod	ile_etc):	\$13 818-1000	
530671 LHS Last Name:	/0/7/ First Name:	MI: MI:	Vork Phone:	Regular O.T. Off Shift Duty
Employee #: Unit of Assignment:	Work Assignment (Unit #, Mod			Height: Weight:
		EM EM	Day PM Shift	Regular O.T. Off Shift Shift Duty
Last Name: First Name:	MI: Employee #:	Last Name:	First Name:	
		Last Italiis.	r nst Ivane.	MI: Employee #:
Print Full Name: JAMES ROYA	Employee #: L	137VU2 s	ignature:	
			Ignature: Huns Mapr	
White - LTD Hdqtrs	Canary - Unit Commander	Pink - Di	vision Hdqtrs	Green - Reporting Party

)

236<u>98</u>8

Receiving Bur/Stn/Fac: / MACIBU/LOST HILLS	Report Data: 29/1	4 Time://22	SC#2367172
Investigating Bur Stil Pac MALIBU / LOST HILLS	URN #:		IAB #:
and a state of the second s			
In Person     Commendable Restraint     Discourtesy       Telephone     Exemplary Conduct     Dishon esty       800 Line     Tactical Excellence     Unreasonable       E-Mail/Fax     Improper Tac		Neglect of Duty Operation of Vehicles Off Duty Conduct Harassment Discrimination Other	Policy/Procedures Response Time Traffic Citation Other
Last Name: DovslAS First Name	" GEN	MI:	Sex Age Race:
	HIGO City:	BOURA	$\begin{array}{c c} 1 & -1 \\ \hline & & \\ \hline \\ \hline$
Home Phone:	5-370-2300	Cell Phone:	(A) /1501
Home E-Mail Address:	Work E-Mail Add	lress:	
Third Party: Yes 🗌 No 🕱 Present at Incident: Yes 🖵	No []	****	
Has any member of this Department attempted to discourage you in any way from bringing this mat			
If Yes, Who?		Yes	No
Last Name: First Nam	ne:	MI:	Sex: Age: Race:
Residence:	City:		State: Zip:
77 D		· · · · · · · · · · · · · · · · · · ·	
Home Phone: Work Phone:		Cell Phone:	
Home E-Mail Address:	Work E-Mail Ad	dress:	
Date: Q / Time: 1200 City or Station Area:	AA A1 . Q		PD:
1/29/19 1200	MARISA	, <u>, , , , , , , , , , , , , , , , </u>	P70//
Location/Address: 6050 TRANCAS Composis of Contact/Event 1 Doctor Strange	IN KOAD		
Synopsis of Contact/Exercity DovGLAS SALD BE DEENTY BLOWER FOR THEIR OVTS	WANTED TO TH	HANK DEDVIY TI	LENEN AND
MANTY BLOWER POR THEIR OUTS	TANDING WOR	K ON A JOIN	
INVOLVING HOMELESS ENCAMPME Was a Supervisor Present? Yes No V Last Name:	First Name:	MI: Rank:	Employee #:
Last Name: First Name:	MI: Race: Sex:	Home Phone:	Work Phone:
Residence:	City:	State: Zip:	Cell Phone:
Home E-Mail Address:	Work E-Mail Add	TPSS'	
Last Name: TREINEN First Name: MICHR	MI:	Work Phone: 818 - 878 - 1808	Height: Weight:
Employee #: Unit of Assignment: Work Assignment (Unit 284954 LHS 220 A	#, Module, etc):	78 -3 28 - 78 00 27 Day □ PM Shift □ Shift 7	Regular O.T. Off Shift Shift Duty
Last Name: BNOWER First Name: FROM		Work Phone:	ShiftShiftDuty Height: Weight:
Employee #: Unit of Assignment: Work Assignment (Unit 514204	#, Module, etc):		Regular O.T. Off Shift Duty
Last Name: First Name: MI: Employee #:	Last Name:	First Name:	MI: Employee #:
Print Full Name:			
Print Full Name: JAMES ROYAL Employee	*** 437448	Signature: HUAD NY	/4

Green - Reporting Party

1953 X 3270

237828

	WA	LOS ANGELES COUN TCH COMMANDER'S	TY SHERI SERVICE	FF'S DEI COMME	PARTMENT NT REPORT			2369	78
		·						23620	28- 20
Receiving Bur/Stn/Fac	MALIBU/LOST	HILLS STATION	Report Date:	8-7-14	/ Time: /	120	SC #:	2369	78 D
Investigating Bur/Str/F	"MALB/LOST	Hars	URN #:		,		IAB #:		<u></u>
A an anna A	Conjumationa	en e	and the second second					erina Kur	ning and a
Mail Ja-Person Telephone 800 Line E-Mail/Fax Website	Application to Duties Commendable Restraint Exemplary Conduct Tactical Excellence	Criminal Conduct (A Discourtesy Dishonesty Unreasonable Force Improper Tactics Improper Detention;		•	Neglect of Operation Off Duty C Harassmen Discrimina Other	of Vehicles Conduct at	18	Policy/Proce Response Tir Fraffic Citati Other	ne
Last Name:		First Name:	<u> Cartos Alt</u>		<u>MI:</u>		err Sirve Sour		4
Residence:	VESEY	K	IRK				Sex: M	Age: 54	Race:
28270	O REY DE C	OPAS LN.	· ·	ity: MAL	13)		0	State : A- 90	Zip: 0265
Home Phone:		Work Phone:				5-25	<u> </u>		
Home E-Mail Address:			Work E	-Mail Addre	ss:				
Third Party: Yes 🗌	No Present	at Incident: Yes 🗹 No 🗔			· · · · · · · · · · · · · · · · · · ·				·
Has any member of this Dep If Yes, Who?	partment attempted to discourage you in a	ny way from bringing this matter to the a	attention of the Dep	artment?		Yes 🗌	No 💽		
					en de la companya de La companya de la comp				
Last Name:		First Name:			MI:		Sex:	Age:	Race:
Residence:			Cit	y:				State:	Zip:
Home Phone:		Work Phone:			Cell Phone:				
Home E-Mail Address:			Work	E-Mail Addr	ess:			· · · · ·	• .
			Roman (alexa),	e Aset					
Date: 8-7-14	Time: 1702	City or Station Area: M	ALIBU						RD: 1015
Location/Address: 2	8276 REY	De Copas L	ANE						
Synopsis of Contact/Eve	ent: R/P CALLED	TO COMMEND ]	DEPUTY	CAR	Y ON H	IS Prof	ESSION	AL B	EHAVIOL
WHILE REST	ONDING TO AV			- STA		AND HIS			S WELE
	E OF THE ADD		PREVEN	TION TI		BY Der. C		See Attached	
Was a Supervisor Presen	A 1 T	Name:	First Name:		MI:	Rank:		nployee #:	<u>.                                    </u>
Last Name:	First N	ame: MI:	Race:	Sex:	Home Phone;		Work Pho	ne:	
Residence:	· 	Cit			State:	Zip:	Cell Phon		
Hama IS Mail Add							· · · ·		
Home E-Mail Address:			Work E	-Mail Addre	SS:		·		
Last Name: CAR	· · · · · · · · · · · · · · · · · · ·	First Name: DAVID	MI:		ork Phone: 578 878	1808	Height:		Weight:
Employee #: 517 789	Unit of Assignment: IDI A/MLH	Work Assignment (Unit #, Modu					Regular Shift	O.T. Shift	0ff
Last Name:		First Name:	MI:	·····	ork Phone:	Smit	Height:		Duty Weight:
Employee #:	Unit of Assignment:	Work Assignment (Unit #, Modu	lle, etc):		Day Day Shift		Regular Shift	О.Т.	Off
		- Janaghan - Ja		Shift	Shirt	Shift 🛄	Shift	Shift	Duty
Last Name:	First Name:	MI: Employee #:	Last Name:		First Name:		MI:	Employee #	
				· · · · · · · · · · · · · · · · · · ·	4				
Print Full Name: Ja	SHAL LEORIVAIN	Employee #: 9	134578	Si	gnature .				
White - LTD Hdqtrs	Ca	nary - Unit Commander		Pink - Divi	iston Hdqtrs		· · · · · · · · · ·	Green - I	Reporting Party

Pink - Division Hdqtrs

Green - Reporting Party

**23**69**8**3

11

Receiving Bur/Stn/Fac	DIMALLI		Report Date:	S IN Time:	030 <sup>sc#</sup>	236311
Investigating Bur/Sm/	MAL	CHS	URN #:			
. Terévalit	Continue		nnes Consulation			Narsis-t Dimphilit?
Mail In Person Telephone 800 Line E-Mail/Fax Website	Application to D Commendable R Exemplary Cond Tactical Exceller	uties Criminal Conduc estraint Discourtesy luct Dishonesty nce Unreasonable Fo Improper Tactics	ct (All copies to Unit	Operation Off Duty ( Harassmer Discrimin	of Vehicles Conduct nt	Policy/Procedures Response Time Traffic Citation Other
Last Name:		ر <u>13 ه</u>	illayi Nevi Jalari	12.407. MI:	Sex:	Age: Race:
<u>GEIZ</u> Residence:	LOFF	Firsplame:	TER City	N		State : Zip:
Home Phone: Home E-Mail Address: Home E-Mail Address:	3.0615	FIC COAST Work Phone: NO DFFPGMALL.	HIGHU	2 AV # 752	- MAUR	U. CA 9026
Third Party: Yes 📋	No	Present at Incident: Yes No				·····
Has any member of this De If Yes, Who?	partment attempted to discourag	ge you in any way from bringing this matter to	o the attention of the Depar	tment?	Yes 🗌 No 🗘	Ľ
T and Manage		and the second secon				
Last Name: Residence:	· · · · · · · · · · · · · · · · · · ·	First Name:	······································	MI:	Sex:	Age: Race:
Residence.		• •	City:			State: Zip:
Home Phone:		Work Phone:		Cell Phone:		· · · · · · · · · · · · · · · · · · ·
Home E-Mail Address:			Work E-	Mail Address:		
Date:	Time:	City or Station Area:				
Date: <u> <u> <u> </u> <u> </u></u></u>	1530		MALIB	2	· · · · · · · · · · · · · · · · · · ·	RD: 10色i
Synopsis of Contact/Ev	ent:	CIFIC COA	ST HIE	attured , 1	1 ALBJ	
	E ERAN		ASSIS			ING HIM
ARIDI	<u> </u>					FOOD COULT
Was a Supervisor Preser		Last Name:	First Name:		Rank:	Employee #:
			an an tai	a a se a		
Last Name:		First Name:	MI: Race:	Sex: Home Phone:	Work	Phone:
Residence:			City:	State:	Zip: Cell P	hone:
Home E-Mail Address:	· ·		Work E-N	Mail Address:	I	
Last Name: TELLE		First Name	MT-	Work Phone:	Unich	
TELLE Employee #:	Unit of Assignment:	Jošepu Work Assignment (Unit #, N	Adule etc):	Work Phone: CTE		
525042	MALLH	5 10871	[	EM Day Shift	PM Regular Shift Shift	O.T. Off Shift Duty
Last Name:		First Name:	MI:	Work Phone:	Heigh	t: Weight:
Employee #:	Unit of Assignment:	Work Assignment (Unit #, N	Module, etc):	☐ EM ☐ Day [] Shift Shift	PM Regula Shift Shift	G.T. Doff Shift Duty
		and the second	en andre en Andre en andre en andr		· · · · · · · · · · · · · · · · · · ·	7723
Last Name:	First Name:	MI: Employee #:	Last Name:	First Name	: M	I: Employee #:
Print Full Name		B		0:		
LUPIA	N, FRAY	M- ZG	อยาร	Signature	<u> </u>	<u>pić</u>

Paraiving Duy/Sta Cool			· · · · · · · · · · · · · · · · · · ·	
Receiving Bur/Stn/Fac: NPD / LoST	HULS STATION	Report Date: 8/29/1	4 Time: 1435	sc#2363454
Investigating Bur/Stn/Fac.pg/LOST	HILLS STATION	URN #:		LAB #:
		1		
Mail In Person Telephone 800 Line E-Mail/Fax Website	traint Discourtesy	ll copies to Unit Cmdr) Search, or Arrest	Neglect of Duty Operation of Vehicles Off Duty Conduct Harassment Discrimination Other	Policy/Procedures Response Time Traffic Citation Other
Last Name: LESTER	First Name: BI	RIDGETTE	MI:	Sex Age: Race:
	BULL WAY #B	108 City: MA	AUBU	State : Zip:
Home Phone:	Work Phone:		Cell Phone: 310 - 989	<u>CA 90265</u>
Home E-Mail Address:		Work E-Mail Addre	SS: 210 78 /	- 1203
Third Party: Yes 🗌 No 📈 P	Present at Incident: Yes 📈 No 🗌	]		······
Has any member of this Department attempted to discourage y If Yes, Who?	ou in any way from bringing this matter to the	attention of the Department?	Yes	] No 📕
Last Name:				
Residencè:	First Name:	City:	MI:	Sex: Age: Race:
				State: Zip:
Home Phone: Home E-Mail Address:	Work Phone:	Work F Mail Add	Cell Phone:	
		Work E-Mail Addr	ess:	an an ann an 1961 an ann an Airlean an an an an 1971 an ann an an an 1971 an ann an an 1971 an ann an an an an An ann an a
Date: 8/24/14 Time: 1345 11	City or Station Area:	ниви	a kon di sa kana kana ka	1813
Location/Address: 26664 SEA	GULL WAY AB	108	· · · · · · · · · · · · · · · · · · ·	
Synopsis of Contact/Event: XIP SAID DEPUTY DWD NELPFUL DVR	BOWEN AND	DÉPUTY DEM	ATTED WELE	VERY PLOKESSIMIAL
AND HELPFUL DUR	ING A CALL FOR	SERVICE :	21P SAID SHE	WANTED US TO
KNOW WHAT A GREA	IT JOB THE DEF	NTES DID	•	See Attached
Was a Supervisor Present? Yes 🗔 No 🗶	Last Name:	First Name:	MI: Rank:	Employee #:
	First Name: MI:	Race: Sex:	Home Phone:	Work Phone:
Residence:	Cit	ty:	State: Zip:	Cell Phone:
Home E-Mail Address:		Work E-Mail Addre	SS:	
Last Name:	Eint Name			
Last Name: Employee #: Unit of Assignment:	First Name: MITCHEL	y MI: W	ork Phone: 818 -878-180	Height: Weight:
967116 LHS	101	EM Shift		Regular O.T. Off Shift Shift Duty
Last Name DE MATTEO Employee #: Unit of Assignment:	First Name: MASON		fork Phone:	Height: Weight:
Employee #: 53306 2 Unit of Assignment:	Work Assignment (Unit #, Modu	ile, etc): EM Shift	Day Shift PM Shift	Regular D.T. Dff Shift Duty
Last Name: First Name:	MI: Employee #:			
	MI: Employee #:	Last Name:	First Name:	MI: Employee #:
Print Full Name:AMES Roy	Employee #:	<b>U37448</b> si	gnature: Vien C	
Print Full Name:AMES Roy		y J/ V-10 5	gnature: Veus The	//ə
White - LTD Hdqtrs	Canary - Unit Commander	Pink - Div	ision Hdatrs	Green - Reporting Party

Green - Reporting Party

237000




## **COUNTY OF LOS ANGELES**

FIRE DEPARTMENT

**1320 NORTH EASTERN AVENUE** LOS ANGELES, CALIFORNIA 90063-3294 (323) 881-2401

DARYL L. OSBY FIRE CHIEF FORESTER & FIRE WARDEN

> (818) 508-5205 (310) 317-1802



October 13, 2014

Jim Thorsen, City Manager City of Malibu 23825 Stuart Ranch Road Malibu, CA 90265

Dear Mr. Thorsen:

#### FIRE DEPARTMENT ACTIVITIES FOR SEPTEMBER 2014

The attached report reflects the suppression, rescue, and fire prevention activities conducted by this Fire Department for the month indicated and the activity for the current year.

If you desire any additional information, please do not hesitate to contact me.

Sincerely

ANTHONY M. WHITTLE, ASSISTANT FIRE CHIEF **DIVISION VII, CENTRAL OPERATIONS BUREAU** 

AMW:mg

Enclosures

CARSON

COVINA

CUDAHY

SERVING THE UNINCORPORATED AREAS OF LOS ANGELES COUNTY AND THE CITIES OF:

AGOURA HILLS ARTESIA AZUSA BALDWIN PARK BELL BELL GARDENS BELLFLOWER BRADBÜRY

CALABASAS DIAMOND BAR DUARTE CERRITOS EL MONTE CLAREMONT GARDENA COMMERCE GLENDORA HAWAIIAN GARDENS HAWTHORNE

HIDDEN HILLS HUNTINGTON PARK INDUSTRY INGLEWOOD IRWINDALE LA CANADA FLINTRIDGE LA HABRA

MALIBU MAYWOOD NORWALK LA MIRADA LA PUENTE LAKEWOOD PALMDALE PALOS VERDES ESTATES PARAMOUNT LANCASTER LOMITA LYNWOOD PICO RIVERA

POMONA RANCHO PALOS VERDES ROLLING HILLS ROLLING HILLS ESTATES ROSEMEAD SAN DIMAS SANTA CLARITA

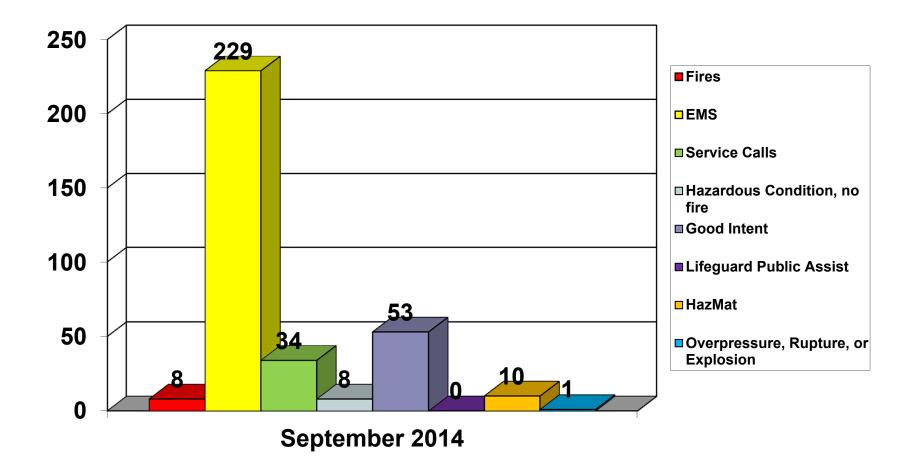
SIGNAL HILL SOUTH EL MONTE SOUTH GATE TEMPLE CITY WALNUT WEST HOLLYWOOD WESTLAKE VILLAGE WHITTIER

ce: Council; CM; PSC 11-5-14agendagle

ATTACHMENT 2

-31-

# City of Malibu Emergency Responses



**TOTAL RESPONSES: 343** 

# City of Malibu Noteworthy Incidents

DATE	TYPE	ADDRESS	DESCRIPTION	PROPERTY LOSS	CONTENTS LOSS	VALUE SAVED
9/1/14	Vehicle Fire	21562 Pacific Coast Hwy	Camper	\$2,000.00		
9/3/14	Overpressure	25163 Malibu Road	Overheated oven (no fire)		· · ·	,,, <u> </u>
9/5/14	Structure Fire	27308 Escondido Beach Road	Small flash fire from butane honey oil operation; one patient with 2 <sup>nd</sup> degree burns on forearm. Scene turned over to sheriff's.	\$1,000.00	\$500.00	
9/6/14	Vehicle Fire	Civic Center Way		\$500.00		•
9/10/14	Trash Fire	29575 Pacific Coast Hwy				
9/11/14	Hazardous Condition	6785 Portshead Road	Tree down entangled in communication lines. Homeowner advised to call professional tree removal service due to exposure to power lines			• • •
9/16/14	Fire, other	6700 Westward Beach	Outside fire, extinguished			
9/18/14	Trash Fire	Pacific Coast Highway				
9/19/14	Trash Fire	32008 Pacific Coast Hwy				
9/24/14	HazMat	21422 Pacific Coast Hwy	Gas leak (no damages)			· · · · · · · · · · · · · · · · · · ·

# City of Malibu Noteworthy Incidents

DATE	TYPE	ADDRESS	DESCRIPTION	PROPERTY LOSS	CONTENTS LOSS	VALUE SAVED
9/25/14	Brush Fire	6800 Westward Beach	Transient warming fire. ¼ acre.			
9/27/14	Hazardous Condition	23000 Pacific Coast Hwy	19' Powerboat in distress with 2 persons on board near Malibu Pier. Towed back to mooring and line caught in impeller was removed.			
	Hazardous Condition	Mostly around Malibu Pier and surrounding beach areas.	Throughout the month, several responses to remove broken pilings. In one instance, pilings were removed due to causing navigation hazards around the pier; on one occasion, a broken piling was slamming against a home.			
				\$3,500.00	\$500.00	

# MALIBU

#### FIRE STATION INSPECTIONS

MONTH: SEPTEMBER 2014

	THIS MONTH	YEAR-TO-DATE	LAST YEAR-TO-DATE						
STATION INSPECTIONS	0	13	27						
HYDRANT INSPECTIONS	0	45	76						
FIRE PREVENTION BUREAU INSPECTIONS	27	263	288						
TOTAL INSPECTIONS	27	321	391						
PLANS CHECKED	31	246	234						

In addition, special activities conducted by the Fire Department include:

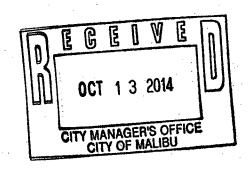
Ride to the Flags Event.

#### Mary Linden

From: Sent: To: Subject: Attachments: McNulty, Timothy <Timothy.McNulty@fire.lacounty.gov> Monday, October 13, 2014 9:14 AM Mary Linden Sept Stats Sept Northern Section Stats.pdf

Sorry, I was out of town and don't know if you received this.

Captain Tim McNulty Northern Section Lifeguard Division L.A.County Fire Dept. 310-394-3261w 310-283-3048c



cc: Council; CU; PSC 11-5-14 agenda file

# 9/1/2014 - 9/30/2014

Area:	•	Attd.	Prevs	Ords	EVR	Major	Minor		Agency Assist	Boat Warning	-		O2 Therapy	AED Applied	Drowning Guarded	Other Fatality
Northern	• • • • •															
	NSH/Day	0	437	225	105	19	7	7	36	· · ·			2			<u>.</u>
··· ,	NSH/Night	22,790	168	131	9				3		1					
· · · · · · · · · · · · · · · · · · ·	MAL	389,500	4,320	1,630	71	10	185	64	44	4	2	20			•	
· · · · · ·	COR	24,890	605	317		1	8	2	1	4		41				
	PDC	164,100	3,030	1,243	49	5	24	16	9	2	1	. 4		1		
·	NIC	17,550	11,375	166			4	6	2			10				
	ZUMA	826,000	19,750	3,727	251	16	155	?	48		· 8					
· ·	Northern	1,444,830	39,685	7,439	485	51	383	?	143	10	12	75	2		· · · · ·	
	Grand Total:	1,444,830	39.685	7,439	485	51	383	?	143	10	12	75	2			