CHAPTER 8 REFERENCES

- Advisory Council on Historic Preservation. 2011. Federal Historic Preservation Case Law, 1966-1996: Thirty Years of the National Historic Preservation Act. Electronic document, http://www.achp.gov/book/TOC2.html. Accessed on September 14, 2011.
- ADWR (Arizona Department of Water Resources). 2009. Arizona Water Atlas. Volume Seven Lower Colorado River Planning Area. Internet Web site: http://www.azwater.gov/AzDWR/StatewidePlanning/WaterAtlas/LowerColoradoRiver/documen ts/Volume_7_final.pdf. Accessed on January 26, 2012.
- _____. 2010a. Published GIS data on Irrigation Non-Expansion Areas. Internet Web site: http://www.azwater.gov/azdwr/GIS/. Accessed on November 5, 2010.
- _____. 2010b. Published GIS data for Active Management Areas, Groundwater Basins, and Planning Areas. Acquired via BLM Arizona State Office eGIS server.
- _____. 2011. 1980 Arizona Groundwater Management Code. Internet Web site: http://www.azwater.gov/AzDWR/WaterManagement/documents/Groundwater_Code.pdf. Accessed on November 5, 2010.
- Alpine, Andrea E., ed. 2010. Hydrological, Geological, and Biological Site Characterization of Breccia Pipe Uranium Deposits in Northern Arizona: U.S. Geological Survey Scientific Investigations Report 2010–5025, 354 p., 1 pl., scale 1:375,000.
- Anderson, G. S., and U. J. Kurze. 1992. "Outdoor Sound Propagation," in Noise and Vibration Control Engineering: Principles and Applications, L. L. Beranek and I. L. Vér (editors), John Wiley & Sons, Inc., New York, N.Y.
- Arizona Audubon. 2011. Arizona's Important Bird Areas Program. Internet Web site: http://iba.audubon.org/iba/viewState.do?state=US-AZ Accessed August 4, 2011.

- Arizona Bureau of Geology and Mineral Technology (now known as Arizona Geological Survey). 1983. Published map of Metallic Mineral Districts of Arizona, by Stanley B. Keith, Don Egest, and Ed DeWitt. Digitized into GIS data by Scott Jonker, EMPSi, August 2011.
- Arizona Bureau of Mines. 1993. Published GIS data on Known Mineral Deposit Areas. Acquired from Anthony Maslowicz, Arizona State Land Department. February 15, 2011.
- Arizona Cattlelog. 2010. Official Publication of the Arizona Cattle Growers Association. Volume 75, Issue 32. July 2010.
- Arizona Climate Change Advisory Group. 2006. Climate Change Action Plan. August 2006.
- Arizona Cooperative Extension. 2009. Arizona Drinking Water Well Contaminants. Internet Web site: http://cals.arizona.edu/pubs/water/az1503.pdf. Accessed on November 5, 2010.
- Arizona Council for Enhancing Recreation and Tourism. 2011. Map for Recreation and Historic Sites in Arizona. Internet Web Site: http://www.arizonaguide.com/arizona-travel-info/arizona-maps. Accessed on August 29, 2011.
- Arizona Department of Agriculture. 2011. Prohibited, Regulated, and Restricted Noxious Weeds. Internet Web site: http://www.azda.gov/psd/quarantine5.htm. Accessed on August 12, 2011.
- Arizona Department of Education, Adult Education Services. 2010. Yuma County Arizona Adult Education Data, Program Year 2009-2010. Internet Web Site: http://www.ade.az.gov/adult-ed/Documents/Countyinfo/Yuma.pdf. Accessed on August 16, 2011.
- ______. 2011. Accountability and Performance Measures for Schools, Dropout Rate Study Report from 1994-1995 through 2009-2010 School Years. Internet Web Site: http://www.ade.az.gov/researchpolicy/dropoutinfo/. Accessed on August 16, 2011.
- Arizona Department of Environmental Quality. 2008. Published GIS data on nonattainment and maintenance areas. Acquired from Anthony Maslowicz, Arizona State Land Department, in conjunction with Nancy Caroli, Arizona Department of Environmental Quality. August 22, 2011.
- Arizona Department of Public Safety. 2010. 2010 Crime in Arizona Report: An Annual Report Compiled by the Access Integrity Unit of the Arizona Department of Public Safety. Internet Web Site: http://www.azdps.gov/About/Reports/docs/Crime_In_Arizona_Report_2010.pdf. Accessed on August 11, 2011.
- Arizona Department of Revenue. 2010. 2010 Annual Report. Table 6: Net Taxable Sales By Transaction Privilege, Use and Severance Tax Classifications. Fiscal Year 2005-05 through Fiscal Year 2009-10. Internet Web Site: http://www.azdor.gov/Portals/0/AnnualReports/FY10%20Annual%20Report_Web.pdf. Accessed on August 12, 2011.
- Arizona Land Resource Information System. 2011a. Published GIS data on incorporated city boundaries.

 Arizona State Land Department. Internet Web site: http://www.land.state.az.us/alris/data.html.

 Acquired from Anthony Maslowicz, Arizona State Land Department. Accessed on May 16, 2011.

- _____. 2011b. Published GIS data on major geologic faults in Arizona. Acquired via BLM Arizona State Office eGIS server.
- Arizona Office of Tourism. 2009. Arizona 2009 Tourism Facts Year-End Summary. Internet Web Site: http://azot.gov/system/files/151/original/2009_AOT_Tourism_Facts_FINAL.pdf?1285367966. Accessed on August 12, 2011.
- Arizona Partners in Flight. 1999. Bird Conservation Plan.
- Arizona Renewable Resource and Transmission Identification Subcommittee. 2009. Final Report of the Arizona Renewable Resource and Transmission Identification Subcommittee. September 2009.
- Arizona Sonora Desert Museum. 2011. Soil Surfaces: Desert Pavements. Internet Web site: http://www.desertmuseum.org/books/nhsd_surfaces.html. Accessed on August 23, 2011.
- Arizona State Demographers Office. 2006. Arizona Department of Economic Security, Research Administration, Population Statistics Unit. Population projected by Demographic Cohort-Component Population Model. Approved by Arizona Department of Economic Security Director, March 31, 2006. Internet Web site: http://www.azstats.gov/population-projections.aspx. Accessed on August 11, 2011.
- Arizona State Land Department. 2011. State Land Department Historical Overview. Internet Web site: http://www.land.state.az.us/history.htm. Accessed on August 12, 2011.
- Arizona State Parks. 2010. Published GIS data on state parks. Acquired via FTP from Vincent Schiavitti. September 1, 2010.
- ______. 2011a. Find a Park. Internet Web site: http://azstateparks.com/find/index.html. Accessed on August 22, 2011.
- ______. 2011b. Arizona State Parks: Press Room. Internet Web site: http://azstateparks.com/press/2009/PR 04-11-09.html. Accessed on August 23, 2011.
- Arizona Trail Association. Undated. What is the Arizona Trail? Internet Web site: http://www.aztrail.org/at about.html. Accessed on August 23, 2011.
- Averitt, Paul and R. B. O'Sullivan. 1969. Coal, in Mineral and Water Resources of Arizona: Arizona Bureau of Mines Bulletin 180, p. 59–69.
- Avian Power Line Interaction Committee. 2006. Suggested Practices for Avian Protection on Power Lines: The State of the Art in 2006. Edison Electric Institute, Avian Power Line Interaction Committee, and the California Energy Commission. Washington, DC, and Sacramento, CA.
- AZ DOC and BLS (Arizona Department of Commerce, Research Administration and the U.S. Department of Labor, Bureau of Labor Statistics). 2010. Internet Web Site: http://www.workforce.az.gov/pubs/labor/azoccproj08-18.pdf. Accessed on August 12, 2011.

| via FTP from Sabra Schwartz on September 1, 2010. |
|--|
| 1999. Nongame and Endangered Wildlife Program. June 1999. Technical Report 142. |
| 2006. Arizona's Comprehensive Wildlife Conservation Strategy: 2005-2015. Phoenix, Arizona May 24, 2006. |
| 2009. Guidelines for Reducing Impacts to Wildlife from Wind Energy Development in Arizona Revised November 23, 2009. |
| 2010. Guidelines for Solar Development in Arizona. March 12, 2010. |
| 2011a. Unpublished GIS data on Conservation Potential, Species and Habitat Conservation Guide Tiers. Acquired via email from Joyce Francis on August 29, 2011. |
| 2011b. Game and Non-Game Species Information. Internet Web site: http://www.azgfd.gov Accessed on August 6, 2011. |
| 2011c. Arizona Interagency Desert Tortoise Team. Internet Web site http://www.azgfd.gov/w_c/desert_tortoise_aidtt.shtml. Accessed on August 15, 2011. |
| 2012. List of Species of Greatest Conservation Need potentially occurring in the Agua Caliento SEZ. List generated by Ginger Ritter on January 19, 2012. |
| In prep. Wildlife of Special Concern in Arizona. Arizona Game and Fish Departmen Publication. Phoenix, Arizona, 32 pp. |
| Undated. Published GIS data on Beier Wildlife Corridors. Acquired via email from Sabr Schwartz. September 1, 2010. |
| AZGS (Arizona Geological Survey). 2008. Potash and Related Resources of the Holbrook Basir Arizona, and map, by Steven L. Rauzi. Open File Report OFR 08-07. |
| 2011. Mineral Resources/Industrial Minerals. Internet Web site http://www.azgs.az.gov/minerals_industrial.shtml. Accessed on August 3, 2011.Becker, Kennet and Jeffrey Altschul. 2008. "Path Finding: The Archaeology of Trails and Trail Systems." In: Jeffrey H. Altschul and Adrianne G. Rankin (Eds.). Fragile Patterns: The Archaeology of the Western Papagueria. SRI Press, Tucson, AZ. |
| Belnap, J., R. Rosentreter, S. Leonard, J. H. Kaltenecker, J. Williams, and D. Eldridge. 2001. Biological So |

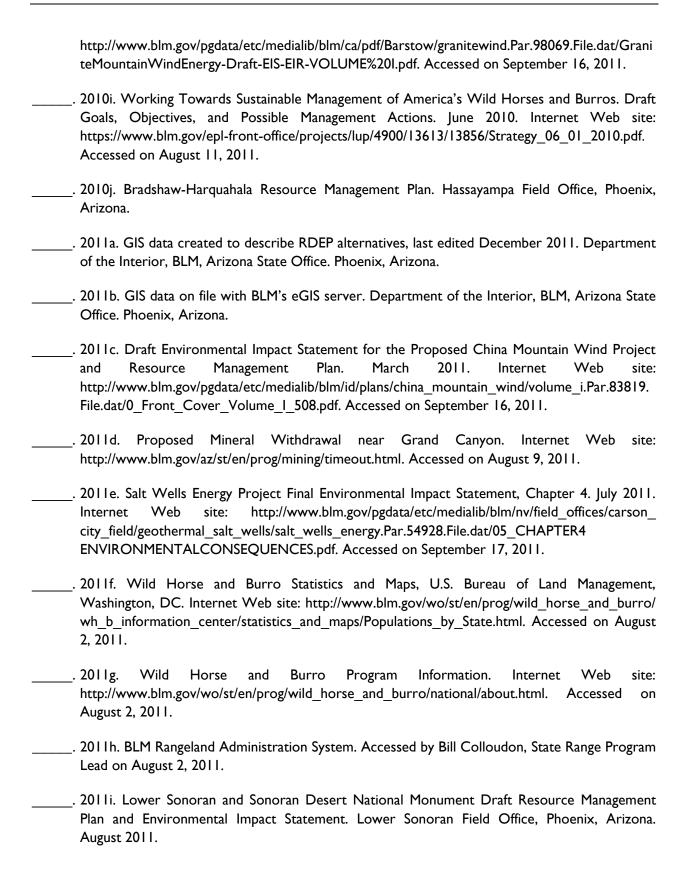
- Belnap, J., R. Rosentreter, S. Leonard, J. H. Kaltenecker, J. Williams, and D. Eldridge. 2001. Biological Soil Crusts: Ecology and Management.
- Berendt, R. D., E. L. R. Corliss, and M. S. Ojalvo. 2000. Quieting: A Practical Guide to Noise Control (Paperback). University Press of Hawaii, Honolulu, HI. October 2000.

- Bishcoff, Matt C. 2008. The Desert Training Center/California-Arizona Maneuver Area, 1942-1944. Volume 2: Historical and Archaeological Contexts for the Arizona Desert. SRI Technical Series 75, Statistical Research Inc., Tucson.
- Black and Veatch. 2007. Arizona Renewable Energy Assessment, Final Report. Prepared for the Arizona Public Service Company, Salt River Project, and Tucson Electric Power Corporation. September 2007.
- BLM (U.S. Department of the Interior, Bureau of Land Management). 1984. Manual 8400—Visual Resource Management. Rel. 8-24. April 5, 1984. BLM, Washington, DC. . 1986a. Handbook H-8410-1—Visual Resource Inventory. Rel. 8-28. January 17, 1986. BLM, Washington, DC. . 1986b. Handbook H-8431-1—Visual Resource Contrast Rating. Rel. 8-30. January 17, 1986. BLM, Washington, DC. . 1998. Phoenix Resource Management Plan and Final Environmental Impact Statement. Phoenix Resource Area. Phoenix, Arizona. . 1991. Safford Resource Area Resource Management Plan and Final Environmental Impact Statement. Safford Resource Area Office, Safford, Arizona. . 1995a. Kingman Resource Area Resource Management Plan and Final Environmental Impact Statement. Kingman Resource Area Office, Kingman, Arizona. . 1995b. Handbook H-8550-1—BLM Interim Management Policy for Lands under Wilderness Review. BLM, Washington, DC. July 5, 1995. . 1997. Final Arizona Statewide Wild and Scenic Rivers Study Report/Record of Decision, Arizona State Office. February 1997. . 2004a. Manual 8120—Tribal Consultation under Cultural Resources. Rel. 8-74. December 3, 2004. BLM, Washington, DC. . 2004b. Handbook H-8120-1—General Procedural Guidance for Native American Consultation. Rel. 8-75. December 3, 2004. BLM, Washington, DC. . 2005a. Working Together for Healthy Lands and Thriving Communities — 2004 Annual Report. Public Affairs, Washington, D.C. . 2005b. Final Programmatic Environmental Impact Statement on Wind Energy Development on BLM-administered Lands in the Western United States. FES 05-11. June 2005. . 2005c. Handbook H-1601-1—Land Use Planning Handbook. Washington, DC. March 2005.

Statement. Lake Havasu Field Office, Lake Havasu, Arizona.

. 2007a. Lake Havasu Field Office Resource Management Plan and Final Environmental Impact

| • | 2007b. Grand Canyon-Parashant National Monument, Vermillion Cliffs National Monument and |
|---|--|
| | Arizona Strip Proposed Resource Management Plans and Final Environmental Impact Statement. Arizona Strip District Office, Phoenix, Arizona. |
| | 2008a. Agua Fria National Monument and Bradshaw-Harquahala Proposed Resource |
| · | Management Plan and Final Environmental Impact Statement. Phoenix District Office, Phoenix, |
| | Arizona. |
| · | 2008b. Record of Decision and Resource Management Plan Amendments for Geothermal Leasing in the Western United States. BLM, Washington, DC. December 2008. |
| · | 2008c. Handbook H-1790-I – National Environmental Policy Act. BLM. Washington, DC. January 2008. |
| | 2008d. Arizona Strip Field Office Resource Management Plan and Record of Decision. Arizona Strip Field Office. St. George, Utah. |
| · | 2008e. Manual H-6840—Special Status Species Management. Revised December 2001. |
| • | 2010a. Resource Potential and Reasonably Foreseeable Development Scenario Report, GIS data |
| | to describe the solar and wind resource potential derived from NREL GIS data, last revised October 2010. Department of the Interior, BLM, Arizona State Office. Phoenix, Arizona. |
| · | 2010b. Bureau of Land Management, Arizona Strategic Goals Summary. April 28, 2010. |
| • | 2010c. Public Land Statistics. Volume 195. BLM/OC/ST-11/001+1165. June 2011. |
| | 2010d. Final Environmental Impact Statement and Proposed Amendment to the California Desert Conservation Area Plan for the Calico Solar (formerly SES Solar One) Project; San Bernardino County, CA. Barstow Field Office, August 2010. Internet Web site: http://www.blm.gov/pgdata/etc/medialib/blm/ca/pdf/Barstow/calico_feis.Par.17665.File.dat/Calico-FEIS-Index.pdf. Accessed on September 15, 2011. |
| | 2010e. Bureau of Land Management News Release: Secretary Salazar Approves Ninth |
| | Commercial-Scale Solar Energy Project on Western Public Land. Internet Web site: http://www.doi.gov/news/pressreleases/Secretary-Salazar-Approves-Ninth-Commercial-Scale-Solar-Energy-Project-on-Western-Public-Lands.cfm. Accessed on September 14, 2011. |
| | 2010f. Bureau of Land Management Plan Amendment/Final EIS for the Genesis Solar Energy |
| | Project. Chapter 4: Environmental Consequences. August 2010. Internet Web site: http://www.blm.gov/pgdata/etc/medialib/blm/ca/pdf/palmsprings/genesis.Par.75675.File.dat/Vol1_ |
| | Genesis%20PA-FEIS_ch4-EnviroConseq.pdf. Accessed on September 16, 2011. |
| · | 2010g. Yuma Field Office Record of Decision and Approved Resource Management Plan. Yuma |
| | Field Office, Yuma, Arizona. January 2010. |
| · | 2010h. Draft Environmental Impact Statement/Environmental Impact Report for the Granite Mountain Wind Energy Project. April 2010. Internet Web site: |



| · | 2011j. http://www.bln Accessed on C | | | Water o/blm/az/pdf | Strategy. s/strategies.Pa | Internet 1625.File.dat/ | Web /Water.pdf. | site: |
|--------|--|---|---|--|---|--|---|------------------------------------|
| | . 2011k. LR2000 | | | a State Offic | e, Arizona. Re | port run Octo | ober 31, 201 | ١. |
| | 2011L. LR2000 |) Database. Bl | _M, Arizon | a State Offic | e, Arizona. Re | port run Nov | ember I, 20I | l. |
| | 2011m. Photos Kate Wynant, | • | | the propose | ed Agua Calier | nte Solar Ener | gy Zone tak | en by |
| | . 2012a. Visual F January 2012 Marcia Rickey, | from John M | • | | | | | |
| · | . 2012b. Draft S Energy Project 2012. | | | | • | | | - |
| BLM ar | nd DOE (U.S. D Energy). 2003. | • | | | - | | • | |
| | 2010. Draft Pro Southwestern | - | | | tatement for S | olar Energy D | evelopment | in Six |
| | 2011. Supplem Development i | | _ | | | oact Statemen | t for Solar E | nergy |
| BLM ar | nd Forest Service Department of Statement of Department of Labor Force, E of Arizona. Into Accessed on A | of Agriculture Geothermal f Labor, Bure mployment, a ernet Web si | e, U.S. For Leasing in au of Labo and Unemp te: http://da | est Service the West or Statistics) loyment Sta |). Final Progr ern United St . 2011a. Local tistics Annual | ammatic Envii ates. October Area Unempl Averages from | ronmental Ir 2008. BLS loyment Stat 2001-2011, | mpact (U.S. istics: State |
| | 2011b. Labor ftp://ftp.bls.gov/ | | • | • | | _ | ernet Web | site: |
| | Estimates, Yohttp://www.bls | uma, Arizo | na. Last | modified | May 17, | 2011. Inter | net Web | Wage site: |
| | as Yuma Co | unty, Arizor | na. Last i | modified o | n August 12 | 2, 2011. Inte | | |

| ` | o. Department of the Interior, Bureau of Reclamation). 2009. Managing Water in the West. The ower Colorado Region, an Overview. March 2009. |
|----------------|---|
| | 010. GIS data on the Central Arizona Project. Acquired via BLM Arizona State Office eGIS erver. |
| | Vanessa. 2011. Personal communication with Vanessa Briceño, realty specialist, Yuma Field Office. August 25, 2011. |
| | D. E. 2007. Clifton Hot Springs, Arizona: GRED III – Final Report. Arizona Geological Survey Contributed Report (CR-07-A). |
| Po | D. E. and C. H. Lowe. 1974. A Digitized Computer Compatible Classification for Natural and otential Vegetation in the Southwest with Particular Reference to Arizona. Ariz. Acad. Sci., uppl. 2. 11p. |
| ca Sc | 981. Published GIS data for Biotic Communities of the Southwest used to describe and alculate areas for Arizona vegetative communities. The Nature Conservancy, Center for cience and Public Policy. Internet Web site: http://azconservation.org/downloads/category/gis/ccessed in August 2011. |
| | f Mines. 1993. GIS data on Known Mineral Deposit Areas. Acquired from Anthony Maslowicz, rizona State Land Department. February 15, 2011. |
| 20 ht | Energy Commission. 2010a. Blythe Solar Power Project: Commission Decision. September 010. CEC-800-2010-009 CMF, Docket Number 09-AFC-6. Internet Web site: ttp://www.energy.ca.gov/2010publications/CEC-800-2010-009/CEC-800-2010-009-CMF.PDF. ccessed on September 16, 2011. |
| D _i | 010b. Palen Solar Power Project: Commission Decision. December 2010. CEC-800-010 CMF, Pocket Number 09-AFC-07. Internet Web site: http://www.energy.ca.gov/2010publications/CEC-800-2010-010/CEC-800-2010-010-CMF.PDF. accessed on September 16, 2011. |
| an Ai Ca | 010c. U.S. Bureau and Land Management and California Energy Commission. Staff Assessment and Draft Environmental Impact Statement and Draft California Desert Conservation Area Plan mendment: Ridgecrest Solar Project – Application for Certification (09-AFC-9), Kern County, California. Internet Web site: http://www.energy.ca.gov/2010publications/CEC-700-2010-08/CEC-700-2010-008.PDF. Accessed on September 16, 2011. |
| 20 ht | 010d. Ivanpah Solar Electric Generating System: Commission Decision. September 2010. CEC-010-004 CMF, Docket Number 07-AFC-5. Internet Web site: http://www.energy.ca.gov/2010publications/CEC-800-2010-004/CEC-800-2010-004-CMF.PDF. accessed on September 16, 2011. |
| | 010e. Imperial Valley Solar Energy Project (Formerly SES Solar Two): Commission Decision. eptember 2010. CEC-800-2010-006 CMF, Docket Number 08-AFC-5. Internet Web site: |

- http://www.energy.ca.gov/2010publications/CEC-800-2010-006/CEC-800-2010-006-CMF.PDF. Accessed on September 17, 2011.
- Canada's National Occupational Health and Safety Resource. 2008. Noise: Basic Information. Internet Web site: http://www.ccohs.ca/oshanswers/phys_agents/noise_basic.html. Accessed on August 30, 2010.
- Cole, Cindy. 2010. Uranium Mining in Region Resumes. Arizona Daily Sun. January 13, 2010. Internet Web site: http://azdailysun.com/news/local/state-and-regional/article_94ceacc4-005e-11df-8ee1-001cc4c03286.html. Accessed on August 10, 2011.
- Czaplewski, N. J. 1987a. Middle Blancan Vertebrate Assemblage from the Verde Formation, Arizona. Contributions to Geology, University of Wyoming 25(2):133-155.
- _____. 1987b. Sigmodont Rodents (Mammalia; Sigmondontinae) from the Pliocene (Early Blancan) Verde Formation, Arizona. Journal of Vertebrate Paleontology 7(2): 183-199.
- D'Azevedo, Warren L. (ed.). 1986. Volume 11, Great Basin, Handbook of North American Indians. Smithsonian Institution, Washington.
- Demsey, K. A. 1990. Geologic Map of Quaternary and Upper Tertiary Alluvium in the Little Horn Mountains 20' x 60' Quadrangle, Arizona: Arizona Geological Survey Open-File Report 90-8. Scale 1:100,000.
- Description of Soil Series. 2010. The University of Arizona Library, Books of the Southwest. Internet Web site: http://southwest.library.arizona.edu/azso/back.I_div.5.html. Accessed on October 29, 2010.
- DOE (U.S. Department of Energy). 2010. Final Environmental Assessment for Department of Energy Loan Guarantee for the Agua Caliente Solar Project in Yuma County, Arizona. U.S. Department of Energy Loan Guarantee Program Office, Washington, DC.
- DOE and BLM (U.S. Department of Energy and U.S. Department of the Interior, Bureau of Land Management). 2008. Final Programmatic Environmental Impact Statement for the Designation of Energy Corridors on Federal Land in 11 Western States (DOE/EIS-0386). November 2008.
- DOI (U.S. Department of Interior). 2011. The Department of the Interior's Economic Contributions. June 21, 2011.
- Duncan J. T., and F. P. Mancini. 1991. Energy Resources of Arizona. Arizona Geological Survey Down-to-Earth Series 1. Published by Arizona Geological Survey. Tucson, Arizona.
- EPA (U.S. Environmental Protection Agency). 1974. Information on Levels of Environmental Noise Requisite to Protect Public Health and Welfare with an Adequate Margin of Safety. Internet Web site: http://nonoise.org/library/levels74/levels74.htm.
- ______. 2007. Emissions and Generation Resource Integrated Database (eGrid). eGrid2007 Version 1.1. Internet Web site: http://cfpub.epa.gov/egridweb/view_st.cfm. Accessed on September 18, 2011.

| 2010a. Unpublished GIS data on Sole Source Aquifers. Acquired via email from Jamelya Curtis and David Albright. December 15, 2010. |
|--|
| 2010b. Primary Distinguishing Characteristics of Level III Ecoregions of the Continental United States, revised July 2010. Internet Web site: http://www.epa.gov/wed/pages/ecoregions/level_iii_iv.htm. Accessed on August 22, 2011. |
| 2011a. Published GIS data for Level III Ecoregions. Acquired via BLM Arizona State Office eGIS server and confirmed using Level III Ecoregions map. Internet Web site: http://www.epa.gov/wed/pages/ecoregions/level_iii_iv.htm. Accessed on August 22, 2011. |
| 2011b. EPA Ecoregions. Last updated on June 20, 2011. Internet Web site: http://www.epa.gov/wed/pages/ecoregions.htm. Accessed on August 23, 2011. |
| 2011c. Level III Ecoregions of the Continental United States, revised January 2011. National Health and Environmental Effects Research Laboratory, U.S. Environmental Protection Agency. Internet Web site: http://www.epa.gov/wed/pages/ecoregions/level_iii_iv.htm. Accessed on August 22, 2011. |
| 2011d. National Ambient Air Quality Standards. Internet Web site: http://www.epa.gov/air/criteria.html. Accessed on August 22, 2011. |
| 2011e. EPA Green Book. Updated April 21, 2011. Internet Web site: http://www.epa.gov/oaqps001/greenbk/. Accessed on August 22, 2011. |
| 2011f. Sole Source Aquifer Protection Program. Internet Web site: http://water.epa.gov/infrastructure/drinkingwater/sourcewater/protection/solesourceaquifer.cfm. Accessed on November 10, 2011. |
| FAA (Federal Aviation Administration). 2000. Proposed Construction or Alteration of Objects That May Affect the Navigable Airspace, Advisory Circular 70/7460-2K, U.S. Department of Transportation. |
| Farmland Information Center. 2010. 2007 NRI: Changes In Land Cover/Use—Analysis. Compiled by Jennifer Dempsey, Northampton, Massachusetts, American Farmland Trust, FIC Fact sheet and technical memo 2010. Internet Web site: |

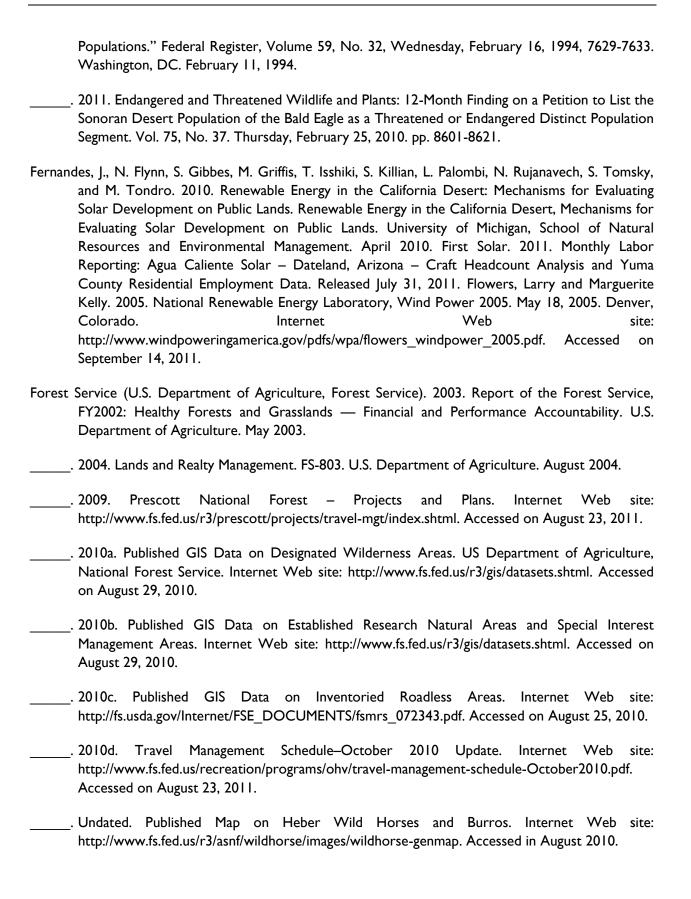
Federal Emergency Management Agency. 2010. Published GIS data on 100-Year Floodplains. Accessed via cd in August 2010.

http://www.farmlandinfo.org/documents/38595/2007_NRI_Analysis_Final.pdf.

- Federal Interagency Council on Trails. 2011. National Trails System Annual Report for FY2010. Federal Interagency Council on Trails, Washington, DC. February 2011. 27pp.
- Federal Register. 1994. Clinton, William J., President of the United States. "Executive Order 12898. Federal Actions to Address Environmental Justice in Minority Populations and Low-Income

August 12, 2011.

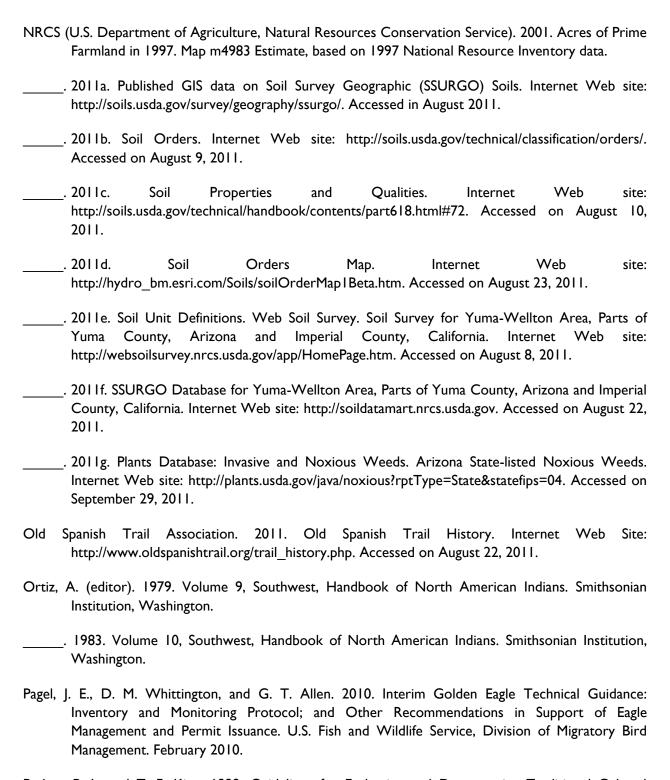
Accessed



- Frisvold, G., W. P. Patton, and S. Reynolds. 2009. Arizona Solar Energy and Economics Outlook. Prepared for Arizona Solar Energy and Economics Summit. January 9, 2009.
- GlobalAir (GlobalAir.com). 2011. Arizona Airports, Public or Private Airports in Arizona. Internet Web site: http://www.globalair.com/airport/Airports_in_Arizona.aspx. Accessed on August 23, 2011.
- Groundwater Protection Council. 2012. Groundwater Protection Council. Internet Web site: http://www.gwpc.org/e-library/documents/state_fact_sheets/arizona.pdf. Accessed on January 4, 2012.
- Headwaters Economics. 2011. Economic Profile System (EPS) Socioeconomic Profiles produced for the State of Arizona. Internet Web site: http://www.headwaterseconomics.org/eps/. Data for Economic Profile System. Accessed on August 9, 2011.
- Heckert, A. B., S. G. Lucas, and A. P. Hunt. 2005. Triassic Vertebrate Fossils in Arizona. pp. 16-44. In: Heckert, A. B. and S. G. Lucas (Eds.) Vertebrate Paleontology in Arizona. New Mexico Museum of Natural History and Science Bulletin Number 29.
- Hendricks, D. M. 1985. Arizona Soils. College of Agriculture, University of Arizona. Internet Web site: http://southwest.library.arizona.edu/azso/front.I_div.I.html. Accessed on August 12, 2011.
- Hoen, B., R. Wiser, P. Cappers, M. Thayer, and G. Sethi. 2009. The Impact of Wind Power Projects on Residential Property Values in the United States: A Multi-Site Hedonic Analysis. Ernest Orland Lawrence Berkeley National Laboratory, Environmental Energy Technologies Division. Internet Web site: http://eetd.lbl.gov/ea/ems/reports/lbnl-2829e.pdf. Accessed on September 14, 2009.
- Honey, J. G. and B. E. Taylor. 1978. A Generic Revision of the Protolabidini (*Mammalia, Camelidae*), with a Description of Two New Protolabidines. Bulletin of the American Museum of Natural History 161(3): 367-426.
- HQ AF Bases, Ranges, and Airspace. 2011. Map for Western States' Military Restricted Airspace. Unclassified. Acquired via email from James Sample. May 11, 2011.
- Hunt, A. P. and V. L. Santucci. 1998. Taxonomy and Ichnofacies of Permian Tetrapod Tracks from Grand Canyon National Park, Arizona. National Park Service Paleontological Research: Technical Report NPS/NRGRD/GRDTR-98/01. pp. 94-96.
- Hunt, A. P., S. G. Lucas, V. L. Santucci, and D. K. Elliot. 2005. Permian Vertebrates of Arizona. pp. 10-15.
 In: Heckert, A. B. and S. G. Lucas (Eds.). Vertebrate Paleontology in Arizona. New Mexico Museum of Natural History and Science Bulletin Number 29.
- Iberdrola Renewables. 2008. Tule Wind Power Project Fact Sheet: A Green Energy Opportunity. Internet Web site: http://www.iberdrolarenewables.us/tulewind/pdf/Fact-Sheet.pdf. Accessed on September 16, 2011.
- ______. 2010a. Dry Lake Wind Power Project Fact Sheet. Internet Web site: http://www.iberdrolarenewables.us/pdf/Dry-Lake-fact-sheet-final.pdf. Accessed on September 16, 2011.

- ______. 2010b. Twin Buttes Wind Power Project Fact Sheet. Internet Web site: http://www.iberdrolarenewables.us/pdf/Twin_Buttes_Fact_Sheet.pdf. Accessed on September 16, 2011.
- Intergovernmental Panel on Climate Change. 2007. The Fourth Assessment Report of the Intergovernmental Panel on Climate Change. February 2007.
- Jarvis, T. D. 2006. Cultural Resources on the Bureau of Land Management Lands: An Assessment and Needs Analysis. National Trust for Historic Preservation, Washington, DC.
- Kaufmann, K. 2011. Solar Millennium Changes Blythe Project to Photovoltaic: Panels Instead of Troughs May Mean Fewer Jobs, Less Water Use. The Desert Sun. August 19, 2011. Internet Web site: http://www.mydesert.com/article/20110819/BUSINESS/110819002/Solar-Millennium-changes-Blythe-project-photovoltaic. Accessed on September 16, 2011.
- Keith, Stanley, B. Gest, D. E. DeWitt, Ed Toll, Netta Woode, and B. A. Everson. 1983. Metallic Mineral Districts and Production in Arizona. Arizona Bureau of Geology and Mineral Technology.
- Kirschbaum, M. A. and L. R. H. Biewick. 2000. A Summary of the Coal Deposits in the Colorado Plateau: Arizona, Colorado, New Mexico, and Utah, Chapter B. In: Kirschbaum, M. A., L. N. R. Roberts, and L. R. H. Biewick (Eds). Geologic Assessment of Coal in the Colorado Plateau: Arizona, Colorado, New Mexico, and Utah, compiled by Colorado Plateau Coal Assessment Group: U.S. Geological Survey Professional Paper 1625-B, Version 1.0, B1-B99. [CD-ROM]. Internet Web site: http://pubs.usgs.gov/pp/p1625b/Reports/Chapters/Chapter_B.pdf. Accessed on July 26, 2011.
- Lindsay, E. H. and N. T. Tessman. 1974. Cenozoic Vertebrate Localities and Faunas in Arizona. Journal of the Arizona Academy of Science 9(1):3-24.
- Lower Colorado River Multi-Species Conservation Program. 2004. Lower Colorado River Multi-Species Conservation Program, Volume II: Habitat Conservation Plan. December 17, 2004. J&S 00450.00 Sacramento, California.
- Lucas, S. G., A. B. Heckert, and L. H. Tanner. 2005a. Arizona's Jurassic Fossil Vertebrates and the Age of the Glen Canyon Group. pp. 95-104. In: Heckert, A. B. and S. G. Lucas (Eds.). Vertebrate Paleontology in Arizona. New Mexico Museum of Natural History and Science Bulletin Number 29.
- Lucas, S. G., C. Lewis, W. R. Dickinson, and A. B. Heckert. 2005b. The Late Cretaceous Tucson Mountains Dinosaur. In Heckert, A. B. and S. G. Lucas. Vertebrate Paleontology in Arizona. New Mexico Museum of Natural History and Science Bulletin Number 29.
- Manci, K. M., D. N. Gladwin, R. Villella, and M. G. Cavendish. 1988. Effects of Aircraft Noise and Sonic Booms on Domestic Animals and Wildlife: A Literature Synthesis. Fort Collins, Colorado. U.S. Department of the Interior, Fish and Wildlife Service, National Ecology Research Center.

- McCord II, R. D. and D. D. Gillette. 2005. Cretaceous Vertebrates of Arizona. pp. 94-103. In: McCord II, R. D. (Ed.). Vertebrate Paleontology of Arizona. Mesa Southwest Museum Bulletin Number 11.
- McFadden, L. D., S. G. Wells, and M. J. Jercinovich. 1987. Influences of Eolian and Pedogenic Processes on the Origin and Evolution of Desert Pavements. Geology, v. 15, pp. 504-508.
- McKinnon, Shaun. 2011. Arizona Greenhouse-Gas Rules to be Enforced by EPA. The Arizona Republic. January 2, 2011.
- Morgan, G. S. and R. S. White, Jr. 2005. Miocene and Pliocene Vertebrates from Arizona. pp. 115-136. In: Heckert, A. B. and S. G. Lucas (Eds.). Vertebrate Paleontology in Arizona. New Mexico Museum of Natural History and Science Bulletin Number 29.
- National Agricultural Imagery Program. 2010. Aerial image of Agua Caliente SEZ. Farm Service Agency, U.S. Department of Agriculture.
- National Atlas. 2010. Published GIS Data on Airports. Internet Web site: http://www.nationalatlas.gov/. Accessed on August 17, 2010.
- National Renewable Energy Lab. 2007. National Renewable Energy Lab—Biomass Resource Assessment [Arizona]. U.S. Department of Energy, Office of Energy, Efficiency, and Renewable Energy. Internet Web site: http://en.openei.org/wiki/NREL-Biomass_Resource_Assessment#References. Accessed on August 3, 2011.
- _____. 2010. GIS data on Solar Direct Normal Irradiance and Wind Potential Watts Per Meter for Arizona. Internet Web site: http://www.nrel.gov/gis/data.html. Accessed on August 2010.
- ______. 2011. Concentrating Solar Power Projects: Nevada Solar One. Status Update: September 7, 2011. Internet Web site: http://www.nrel.gov/csp/solarpaces/project_detail.cfm/projectID=20. Accessed on September 16, 2011.
- National Wetlands Inventory. 2010. Published GIS Data on Wetlands. Internet Web site: http://www.fws.gov/wetlands/Data/Data/Download.html#State. Accessed on August 16, 2010.
- NatureServe. 2011. NatureServe Explorer Species Information. Internet Web site: http://www.natureserve.org/explorer/. Accessed on September 20, 2011.
- Nesbitt, S. 2005. Stratigraphy and Tetrapod Fauna of Major Quarries in the Moenkopi Formation (Early-Middle Triassic) Along the Little Colorado River of Northern Arizona. pp. 18-33. In: McCord, R. D. (Ed.). Vertebrate Paleontology of Arizona. Mesa Southwest Museum Bulletin Number 11.
- NPS (U.S. Department of the Interior, National Park Service). 2001. Old Spanish Trail Feasibility Study and Environmental Assessment. July 2001. U.S. Department of the Interior, National Park Service, Washington, DC.
- _____. Undated. Brochure: Juan Bautista de Anza. U.S. Department of the Interior, National Park Service.



- Parker, P. L. and T. F. King. 1998. Guidelines for Evaluating and Documenting Traditional Cultural Properties. U.S. Department of the Interior, National Park Service, Washington, DC.
- Parker, W. G. 2005. Faunal Review of the Upper Triassic Chinle Formation of Arizona. pp. 34-54. In: McCord, R. D (Ed.). Vertebrate Paleontology of Arizona. Mesa Southwest Museum Bulletin Number 11.

- Pedden, M. 2006. Analysis: Economic Impacts of Wind Applications in Rural Communities, June 18, 2004 January 31, 2005. Subcontract Report NREL/SR-500-39099, January 2006. Internet Web Site: http://www.windpoweringamerica.gov/pdfs/wpa/econ_dev_casestudies_overview.pdf. Accessed on September 14, 2011.
- Peirce, H. W., K. B. Stanton, and J.C. Wilt. 1970. Coal, Oil, Natural Gas, Helium, and Uranium in Arizona. The Arizona Bureau of Mines. Bulletin 182. 1970. Reprinted 1975.
- POWERmap (a division of Platts). 2010. Transmission line GIS data. August 27, 2010.
- Rauzi, S. L. 2002. "Arizona Has Salt." Circular 30. Published by the Arizona Geological Survey. Tucson, Arizona. January 2002.
- _____. 2008. Potash and Related Resources of the Holbrook Basin, Arizona. Open-File Report 08-07. Published by the Arizona Geological Survey. Tucson, Arizona. August 2008.
- Rauzi, S. L. and L. D. Fellows. 2003. "Arizona Has Helium." Arizona Geology. Volume 22, Number 4. Published by the Arizona Geological Survey. Internet Web site: http://www.azgs.az.gov/arizona_geology/archived_issues/Winter_2003.pdf. Accessed on July 25, 2011.
- Rayle and Swanson. 2011. Cultural Resource Assessment of Renewable Energy Development Areas in Arizona. Environmental Planning Group, Phoenix.
- Renewable Energy Focus. 2010. "Solar energy could create 54,000 jobs in Arizona." Internet Web site: http://www.renewableenergyfocususa.com/view/8872/solar-energy-could-create-54000-jobs-in-arizona/. Accessed on August 8, 2011.
- Rhaman, T. and K Uhlman. 2009. Predicting Groundwater Vulnerability to Nitrate in Arizona. Internet Web site: http://ag.arizona.edu/azwater/publications.php?rcd_id=68.
- Richard, S. M., S. J. Reynolds, J. E. Spencer, and P. A. Pearthree (compilers). 2000. Geologic Map of Arizona: Arizona Geological Survey Map M-35. I sheet. Scale 1:1,000,000.
- Sauter, Matt, M. R. Pasenko, M. X. Kirby. 2011a. Paleontological Resource Assessment of Renewable Energy Development Areas in Arizona. Unpublished report prepared for the RDEP by EPG.
- _____. 2011b. Draft Paleontological Resource Assessment of the Agua Caliente Solar Energy Zone, Yuma County, Arizona. Unpublished report prepared for the RDEP by EPG.
- Secretary of the Interior. 2010. Renewable Energy Development by the Department of the Interior, Amendment No. I to Secretarial Order 3285, February 22. Available at: http://elips.doi.gov/app_so/act_getfiles.cfm?order_number=3285A1
- Spencer, J. E. 1995. Geologic Map of the Little Horn Mountains 30' x 60' Quadrangle, Southwestern Arizona: Arizona Geological Survey Open-File Report 95-1. Scale 1:100,000.

- Spencer, J. E. and S. J. Reynolds (Eds.) 1989. Geology and Mineral Resources of the Buckskin and Rawhide Mountains, West-Central Arizona. Arizona Geological Survey Bulletin 198 (Shackelford Volume). Tucson, Arizona.
- Spier, Leslie. 1933. Yuman Tribes of the Gila River. University of Chicago Press, Chicago.
- Singh, M. M. 2008. Mineral Resources: Copper Mining in Arizona. Arizona Department of Mines and Mineral Resources. December 2008. No. 50.
- Singh, V., J. Fehrs, and BBC Research and Consulting. 2001. Renewable Energy Policy Project, Research Report. November 2001. No. 13: The Work that Goes Into Renewable Energy. Internet Web site: http://www.repp.org/articles/static/1/binaries/LABOR_FINAL_REV.pdf. Accessed on September 15, 2011.
- Sterzinger, G., F. Beck, and D. Kostiuk. 2003. The Effect of Wind Development on Local Property Values. Renewable Energy Policy Project, Analytical Report. May 2003. Internet Web site: http://www.repp.org/articles/static/1/binaries/wind_online_final.pdf. Accessed on September 17, 2003.
- Stone, Connie L. 1986. Deceptive Desolation: Prehistory of the Sonoran Desert in West Central Arizona. Cultural Resource Series No. 1. U.S. Bureau of Land Management, Arizona State Office, Phoenix.
- ______. 1987. People of the Desert, Canyons, and Pines: Prehistory of the Patayan Country in West Central Arizona. Cultural Resource Series No. 5. U.S. Bureau of Land Management, Arizona State Office, Phoenix.
- ______. 1991. The Linear Oasis: Managing Cultural Resources Along the Lower Colorado River. Cultural Resource Series No. 6. U.S. Bureau of Land Management, Arizona State Office, Phoenix.
- SWReGAP (The Southwest Regional Gap Analysis Project). 2011. Published data on GIS Stewardship dataset. Internet Web site: http://fws-nmcfwru.nmsu.edu/swregap/Stewardship/Default.htm. Accessed on January 17, 2011.
- Tomida, Y. 1987. Small Mammal Fossils and Correlation of Continental Deposits, Safford and Duncan Basins, Arizona, USA. pp. 1-141. National Science Museum, Tokyo.
- Turner, R. M. and D. E. Brown. 1994. Sonoran Desertscrub. In: Biotic Communities: Southwestern United States and Northwestern Mexico. D. E. Brown (Ed.). University of Utah Press, Salt Lake City, Utah.
- U.S. Census Bureau. 1980. 1980 Census of Population: General Population Characteristics, United States Summary. Internet Web site: http://www2.census.gov/prod2/decennial/documents/1980/1980censusofpopu8011u_bw.pdf. Accessed on August 12, 2011.
- ______. 2000a. American FactFinder 2000 Demographic Profile Data, a Profile of General Population and Housing Characteristics: 2000. Internet Web site: http://factfinder2.census.gov/faces/nav/jsf/pages/index.xhtml. Accessed on August 9, 2011.

| 2000b. Population Change and Distribution: Census 2000 Brief, 1990 to 2000. Internet Web site: http://www.census.gov/prod/2001pubs/c2kbr01-2.pdf. Accessed on August 12, 2011. |
|---|
| 2000c. Resident Population and Apportionment of the U.S. House of Representatives. |
| Population Statistics for the State of Arizona from 1870 to 2000. Internet Web site: http://www.census.gov/dmd/www/resapport/states/arizona.pdf. Accessed on August 12, 2011. |
| 2008. U.S. Population Projections: National Population Projections, Released 2008 (Based on Census 2000). Projected Population by Single Year of Age, Sex, Race, and Hispanic Origin for the United States: July I, 2000 to July I, 2050. Internet Web site: http://www.census.gov/population/www/projections/downloadablefiles.html. |
| 2009. American Community Survey Data 2005-2009. Internet Web site: http://www.census.gov/acs/www/. Accessed on August 9, 2011. |
| 2010a. American FactFinder – 2010 Demographic Profile Data, a Profile of General Population and Housing Characteristics: 2010. Internet Web site: http://factfinder2.census.gov/faces/nav/jsf/pages/index.xhtml. Accessed on August 9, 2011. |
| 2010b. American FactFinder – Select Characteristics for Yuma County and Census Tract 121. 2010 Census Summary File I, Tables P5, P8, PCT4, PCT5, PCT8, and PCT11. Internet Web site: http://factfinder2.census.gov/faces/tableservices/jsf/pages/productview.xhtml?fpt=table. Accessed on August 15, 2011. |
| 2010c. Census Summary File 1, Tables P5, P8, PCT4, PCT5, PCT8, and PCT11. Internet Web site: http://factfinder2.census.gov/faces/tableservices/jsf/pages/productview.xhtml?fpt=table. Accessed on August 15, 2011. |
| 2011. State & County QuickFacts – Demographic, Business, and Geography Profile Data for the State of Arizona and the United States. Last revised June 3, 2011. Internet Web site: http://quickfacts.census.gov/qfd/states/04000.html. Accessed on August 13, 2011. |
| U.S. Department of Education, Institute of Education Sciences. 2011. Pupil-to-Teacher Ratio by County for the State of Arizona for the 2000-01, 2005-06, and 2009-10 School Years. National Center for Education Statistics. Internet Web site: http://nces.ed.gov/ccd/bat/. Accessed on August 11, 2011. |
| U.S. Energy Information Administration. 2010. Annual Energy Outlook. August 2010. |
| U.S. Federal Highway Administration. 2006. Highway Construction Noise Handbook. Chapter 9. August 2006. Internet Web site: http://www.fhwa.dot.gov/environment/noise/construction_noise/handbook/handbook/9.cfm. Accessed on December 12, 2010. |

Bird Program Strategic Plan 2004-2014.

USFWS (U.S. Fish and Wildlife Service). 2004. A Blueprint for the Future of Migratory Birds. Migratory

| 2010. Published GIS Data on Critical Habitat for Threatened and Endangered Species. Internet Web site: http://criticalhabitat.fws.gov/. Accessed on August 31, 2010. |
|---|
| 2011a. Land-Based Wind Energy Guidelines. Draft July 12 2011. |
| 2011b. Draft Eagle Conservation Plan Guidance. January 2011. |
| USGS (U.S. Geological Survey). 1995. Groundwater Atlas of the United States: Basin and Rang Aquifers. Internet Web site: http://pubs.usgs.gov/ha/ha730/ch_c/C-text3.html. Accessed of September 29, 2011. |
| 2002. Published GIS data on physiographic provinces. Internet Web site http://water.usgs.gov/GIS/metadata/usgswrd/XML/physio.xml#stdorder. Accessed on August 1 2011. |
| 2003. Published GIS data on active mines and mineral plants in the U.S. Internet Web sit http://tin.er.usgs.gov/mineplant/. Accessed on August 4, 2011. |
| 2004. National Gap Analysis Program Provisional Digital Land Cover Map for the Southwester United States. Version 1.0. RS/GIS Laboratory, College of Natural Resources, Utah Stat University. |
| 2005. Published GIS data on geology. Internet Web sith http://tin.er.usgs.gov/geology/state/state.php?state=AZ. Accessed on August 17, 2011. |
| 2010. Digital GIS elevation model of the state of Arizona, used in slope model. Acquired via BLI Arizona State Office eGIS server. |
| 2011a. Soil Crust Information. Internet Web site: http://www.soilcrust.org. Accessed on Augus 23, 2011. |
| 2011b. Eolian Processes. Internet Web site: http://pubs.usgs.gov/gip/deserts/eolian/. Accessed of August 23, 2011. |
| USGS National Gap Analysis Program. 2004. Provisional Digital Land Cover Map for the Southwester United States. Version 1.0. RS/GIS Laboratory, College of Natural Resources, Utah State University. |
| 2005. Southwest Regional GAP Analysis Project—Land Cover Descriptions. RS/GIS Laborator College of Natural Resources, Utah State University |
| |

- Veatch, A. C. 1911. Coal Deposits near Pinedale, Navajo County, Arizona. In: Campbell, M. R. (Ed.). Contributions to Economic Geology 1909. U.S. Geological Survey Bulletin 431, pp. 239-242.
- Western Governors' Association and DOE (U.S. Department of Energy). 2009. Western Renewable Energy Zones Phase I Report; Mapping concentrated, high quality resources to meet demand in the Western interconnection's distant markets. June 2009.WFDSS (Wildland Fire Decision Support System). 2009. Published GIS data for Class I Airsheds. Internet Web site:

- http://wfdss.usgs.gov/wfdss_help/WFDSSHelp_Class I_Airshed_ Boundary.html. Accessed on August 2011.
- Williams, Colin F., M. J. Reed, R. H. Mariner, J. DeAngelo, S. P. Galanis, Jr. 2008. Assessment of Moderate- and High-Temperature Geothermal Resources of the United States. U.S. Geological Survey Fact Sheet 2008-3082.
- World Resources Institute. 2003. Climate Analysis Indicators Tools, version 1.5. Internet Web site: http://cait.wri.org.
- WRDC (Water Resources Development Commission). 2011. Final Report, Committee Reports, Volume II, October 1, 2011, Internet Web site: http://www.azwater.gov/azdwr/default.aspx. Accessed on December 30, 2011.
- Yuma County. 2010. Yuma County Arizona: County Profile, Powerpoint Presentation. Internet Web site: http://yumacountyaz.gov/Modules/ShowDocument.aspx?documentid=11076. Accessed on November 8, 2011.
- Yuma County Chamber of Commerce. 2009. Military Bases in Yuma County. Internet Web site: http://www.yumachamber.org/military.html. Accessed on November 8, 2011.
- Zillow.com. 2011. Housing Prices for Arizona. Internet Web site: http://www.zillow.com/local-info/AZ-home-value/r_8/#metric=mt%3D34%26dt%3D1%26tp%3D6%26rt%3D14%26r%3D8 %252C394976%252C395167%252C395002%26el%3D0. Accessed on August 13, 2011.

This page intentionally left blank.